

Country Information and Guidance Iraq: Security situation

Version 1.0 November 2015

Preface

This document provides country of origin information (COI) and guidance to Home Office decision makers on handling particular types of protection and human rights claims. This includes whether claims are likely to justify the granting of asylum, humanitarian protection or discretionary leave and whether – in the event of a claim being refused – it is likely to be certifiable as 'clearly unfounded' under s94 of the Nationality, Immigration and Asylum Act 2002.

Decision makers must consider claims on an individual basis, taking into account the case specific facts and all relevant evidence, including: the guidance contained with this document; the available COI; any applicable caselaw; and the Home Office casework guidance in relation to relevant policies.

Country Information

The COI within this document has been compiled from a wide range of external information sources (usually) published in English. Consideration has been given to the relevance, reliability, accuracy, objectivity, currency, transparency and traceability of the information and wherever possible attempts have been made to corroborate the information used across independent sources, to ensure accuracy. All sources cited have been referenced in footnotes. It has been researched and presented with reference to the Common EU [European Union] Guidelines for Processing Country of Origin Information (COI), dated April 2008, and the European Asylum Support Office's research guidelines, Country of Origin Information report methodology, dated July 2012.

Feedback

Our goal is to continuously improve the guidance and information we provide. Therefore, if you would like to comment on this document, please e-mail us.

Independent Advisory Group on Country Information

The Independent Advisory Group on Country Information (IAGCI) was set up in March 2009 by the Independent Chief Inspector of Borders and Immigration to make recommendations to him about the content of the Home Office's COI material. The IAGCI welcomes feedback on the Home Office's COI material. It is not the function of the IAGCI to endorse any Home Office material, procedures or policy.

IAGCI may be contacted at:

Independent Chief Inspector of Borders and Immigration,

5th Floor, Globe House, 89 Eccleston Square, London, SW1V 1PN.

Email: chiefinspectorukba@icinspector.gsi.gov.uk

Information about the IAGCI's work and a list of the COI documents which have been reviewed by the IAGCI can be found on the Independent Chief Inspector's website at http://icinspector.independent.gov.uk/country-information-reviews/

Contents

Prefa	ıce	2
Guid	ance	4
1.	Introduction	4
	1.1 Basis of Claim	4
2.	Consideration of Issues	4
	2.1 Is the person's account credible?	4
	2.2 Do conditions in Iraq engage Article 15(c) of the Qualification Directive?	? 4
	2.3 Are those at risk able to relocate within Iraq?	5
	2.4 If refused, is a claim likely to be certifiable as 'clearly unfounded' under section 94 of the Nationality, Immigration and Asylum Act 2002?	
3.	Policy Summary	6
Cour	ntry Information	8
4.	Overview	8
5.	New government and policies	13
6.	Recent trends in violence in Iraq	15
7.	Displacement	25
8.	Sectarianism	27
9.	Security situation by governorate	28
	9.1 Baghdad	28
	9.2 Babil	44
	9.3 Southern governorates of Basrah, Najaf, Muthanna, Thi-Qar, Missan, Quadissiya and Wassit	47
	9.4 Kurdistan Region of Iraq: Erbil, Dahuk and Sulamaniyah governorates.	54
Versi	ion Control and Contacts	60

Guidance

Date updated: 17 November 2015

1. Introduction

- 1.1 Basis of Claim
- 1.1.1 That the security situation in Iraq presents a real risk which threatens life or person such that removal would be in breach of Article 15(c) of European Council Directive 2004/83/EC of 29 April 2004 ('the Qualification Directive'), which applies where there is a serious and individual threat to a civilian's life or person by reason of indiscriminate violence in situations of international or internal armed conflict.
- 1.2 Other points to note
- 1.2.1 An assessment of protection needs under Article 15(c) of the Qualification Directive (QD) should only take place if the person is unable to establish a need for refugee protection or for subsidiary protection under Article 15(a) or (b) of the QD.
- 1.2.2 For consideration of Humanitarian Protection because of the prevailing humanitarian conditions, see Iraq, Country Information and Guidance humanitarian situation in Baghdad, the south (including Babil) and the Kurdistan Region of Iraq

2. Consideration of Issues

- 2.1 Is the person's account credible?
- 2.1.1 For information on assessing credibility, see sections 4 and 5 of the <u>Asylum</u> Instruction on Assessing Credibility and Refugee Status.
- 2.1.2 Decision makers must also check if there has been a previous application for a UK visa or another form of leave. Asylum applications matched to visas should be investigated prior to the asylum interview (see the <u>Asylum</u> Instruction on Visa Matches, Asylum Claims from UK Visa Applicants).
- 2.1.3 Decision makers should also consider the need to conduct language analysis testing (see the <u>Asylum Instruction on Language Analysis</u>).
- 2.2 Do conditions in Iraq engage Article 15(c) of the Qualification Directive?
- 2.2.1 Article 15(c) of the QD applies only to civilians, who must be genuine non-combatants and not those who are party to the conflict. Civilians include former combatants who have genuinely and permanently renounced armed activity, although consideration must be given to whether any exclusion provisions apply.
- 2.2.2 In the Country Guidance (CG) case of <u>AA (Article 15(c)) (Rev 1) Iraq CG [2015] UKUT 544 (IAC) (30 September 2015)</u>, which replaces all other country guidance on Iraq, the Upper Tribunal (UT) found that:
 - '[T]here is at present a state of internal armed conflict in certain parts of Iraq, involving government security forces, militias of various kinds, and the

Islamist group known as ISIL. The intensity of this armed conflict in the so-called "contested" areas, comprising the governorates of Anbar, Diyala, Kirkuk (aka Ta'min), Ninewah and Salah Al-din, is such that, as a general matter, there are substantial grounds for believing that any civilian returned there, solely on account of his or her presence there, faces a real risk of being subjected to indiscriminate violence amounting to serious harm within the scope of Article 15(c) of the Qualification Directive' (paragraph 204, subparagraph 1)

- 2.2.3 The UT also found that 'the degree of armed conflict in certain parts of the 'Baghdad Belts' (the urban environs around Baghdad City) is also of the intensity described above, thereby giving rise to a generalised Article 15(c) risk. The parts of the Baghdad Belts concerned are those forming the border between the Baghdad Governorate and the contested areas [i.e. with the governorates of Anbar, Salah Al-Din and Diyala]' (paragraph 204, subparagraph 2)
- 2.2.4 The UT, however, found that 'the degree of armed conflict in the remainder of Iraq (including Baghdad City) is not such as to give rise to indiscriminate violence amounting to serious harm to civilians, irrespective of their individual characteristics, so as to engage Article 15(c)' (paragraph 204, subparagraph 4). The parts of Iraq this applies to are Baghdad governorate (excluding those parts of the 'Belts' that border the governorates of Anbar, Salah Al-Din and Diyala), Babil, the southern governorates of Basrah, Kerbala, Najaf, Muthanna, Thi-Qar, Missan, Quadissiya and Wassit, and the Kurdistan Region of Iraq (KRI) which comprises Erbil, Sulaymaniyah and Dahuk governorates.

2.2.5 The UT also observed that:

'In accordance with the principles set out in <u>Elgafagi (C-465/07) and QD (Iraq) v Secretary of State for the Home Department [2009] EWCA Civ 620, decision-makers in Iraqi cases should assess the individual characteristics of the person claiming humanitarian protection, in order to ascertain whether those characteristics are such as to put that person at real risk of Article 15(c) harm.' (paragraph 204, sub-paragraph 4)</u>

- 2.2.6 See <u>Asylum Instruction, Humanitarian Protection</u>, for further guidance on consideration of factors that may result in persons falling within an enhanced risk category.
- 2.2.7 The security situation, however, remains fluid and decision makers must take into account the person's individual circumstances and the latest country information in assessing if a person is at risk of serious harm (See Country information Sources)

2.3 Are those at risk able to relocate within Iraq?

2.3.1 Internal relocation may be a viable option but only if the risk is not present in the place of relocation and it would not be unduly harsh to expect a person to do so. In the CG case of AA, the UT found that: 'As a general rule, it will not be unreasonable or unduly harsh for a person from a contested area to

- relocate to Baghdad City...or [parts of the] Baghdad Belts [not identified as having a generalised 15(c) risk].
- 2.3.2 Detailed country information and guidance will be available in <u>Iraq: Internal</u> relocation (and technical obstacles)
- 2.3.3 In considering whether or not a person may internally relocate, decision makers must take into account the particular circumstances of the person, the nature of the threat and how far it would extend, and whether or not it would be unduly harsh to expect the person to relocate. This should include consideration of the age, gender, health, ethnicity, religion, financial circumstances and support network of the claimant, as well as the security, human rights and socio-economic conditions in the proposed areas of relocation, including the claimant's ability to sustain themselves.
- 2.3.4 See also Asylum Instruction, <u>Assessing Credibility and Refugee Status</u>, section 8, for general guidance on internal relocation
- 2.4 If refused, is a claim likely to be certifiable as 'clearly unfounded' under section 94 of the Nationality, Immigration and Asylum Act 2002?
- 2.4.1 Where a claim falls to be refused, it is unlikely to be certifiable as 'clearly unfounded' under section 94 of the Nationality, Immigration and Asylum Act 2002.

For further information on certification, see the <u>Asylum Instruction on Non-Suspensive Appeals</u>: Certification Under Section 94 of the NIA Act 2002.

3. Policy summary

- 3.1.1 The security situation in the 'contested areas' of Iraq, identified as the governorates of Anbar, Diyala, Kirkuk, Ninewah and Salah Al-din, has reached such a level that a removal to these areas would breach Article 15(c) of the Qualification Directive (QD).
- 3.1.2 The security situation in the parts of the 'Baghdad Belts' (the areas surrounding Baghdad City), which border Anbar, Salah Al-Din and Diyala governorates, has reached such a level that a removal to these areas would breach Article 15(c) of the QD.
- 3.1.3 In the rest of Iraq the governorates of Baghdad (including Baghdad City), Babil, Basrah, Kerbala, Najaf, Muthanna, Thi-Qar, Missan, Quadissiya and Wassit, and the Kurdistan Region of Iraq (KRI) which comprise Erbil, Sulaymaniyah and Dahuk governorates indiscriminate violence does not reach such a level that is in general a 15(c) risk. However, decision makers should consider whether there are particular factors relevant to the person's individual circumstances which might nevertheless place them at enhanced risk.
- 3.1.4 The security situation remains fluid and decision makers should take into account up-to-date country information in assessing the risk.

- 3.1.5 Internal relocation may be a viable option but only if the risk is not present in the place of relocation and it would not be unduly harsh to expect a person to do so. Each case will need to be considered on its individual facts.
- 3.1.6 Where a claim falls to be refused, it is unlikely to be certifiable as 'clearly unfounded' under section 94 of the Nationality, Immigration and Asylum Act 2002.

Back to Contents

Country Information

Date Updated: 1 April 2015

4. Sources

- 4.1.1 The Upper Tribunal in the CG case of AA (Article 15(c)) (Rev 1) Iraq CG [2015] UKUT 544 (IAC) (30 September 2015) considered various evidence in reaching its conclusions, and which is summarised in the section 'Evidence A Summary' and listed in Appendix A of the determination.
- 4.1.2 The determination was promulgated on 30 September 2015 but the Tribunal sat on 18-19 May, with the majority of the evidence before it covering the country situation in Iraq up to April 2015.
- 4.1.3 For more up-to-date information decision makers can consult the following sources, which provide regular updates on the human rights and security situation in Iraq:

International Organisation for Migration (IOM), Iraq Mission, Displacement Tracking Matrix

Iraq Body Count

Institute for the Study of War

Musings on Iraq, Joel Wing

UNHCR's Refworld database, Iraq

United Nations Iraq, Civilian Casualties

United Nations Iraq, Human Rights

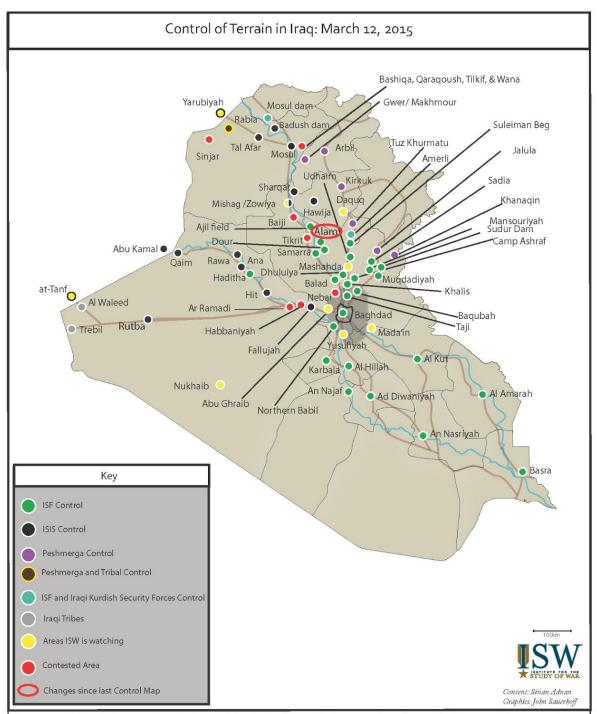
5. Overview

- 5.1.1 Iraq remained one of the most vulnerable states in the world in 2014, ranked 13th on the Fund for Peace's, 'Fragile State's Index', with weak or poor scores against all twelve primary social, economic and political indicators and the lowest possible recorded scores on security apparatus and group grievances, which included internal armed conflict and sectarian based conflicts.¹
- 5.1.2 The Heidelberg Institute for International Conflict Research, Conflict Barometer 2013, ranked the conflict with Sunni militant groups, which had began in 2003, as a war (intensity rating of five, the highest level). Other

¹ Fund for Peace, 'Fragile States Index 2014', http://ffp.statesindex.org/2014-iraq, date accessed: 11 February 2015

- conflicts, including conflict involving AI Sadr and other Shiite militant groups was ranked as a violent crisis (intensity rating of three).²
- 5.1.3 The Institute for the Study of War provided the following snapshot showing control of terrain in Iraq, as of 12 March 2015. For access to the latest map refer to the source directly.

² The Heidelberg Institute for International Conflict Research, Conflict Barometer 2013, http://hiik.de/de/downloads/data/downloads_2013/ConflictBarometer2013.pdf, date accessed: 11 February 2015



The main area of Alam sub-district, northeast of Tikrit, was declared retaken from ISIS by the ISF, Iraqi Shi'a militias, and local Iraqi Sunni fighters on March 9, 2015. Since then, there have been no reports of clashes in the area to suggest a continued presence of ISIS or a concrete effort by ISIS to retake Alam from the control of the combined forces. ISW is therefore changing the status of Alam from ISIS controlled to ISF controlled.

NB: The above map refers to ISIS, an alternative name for ISIL, and the ISF (Iraqi Security Forces). $^{\rm 3}$

³ Institute of the Study of War, Control of Terrain in Iraq, http://www.understandingwar.org/iraq-blog12

Further updates on areas of control are available on the ISW's website: http://www.understandingwar.org/iraq-blog

5.1.4 The UNAMI Report on the Protection of Civilians in Armed Conflict in Iraq: 11 September – 10 December 2014, observing the situation in the country as a whole stated:

'Six months since the so called Islamic State in Iraq and the Levant (ISIL) seized the city of Mosul and instigated the current crisis, the acts of terrorism and the ongoing armed conflict between the Iraqi Security Forces (ISF) and affiliated forces, on the one hand, and ISIL and associated armed groups on the other, continue to take a heavy toll on civilians. The conflict continues to be characterized by widespread acts of violence and gross violations and abuses of human rights of an increasingly sectarian nature. In large areas of the country, violence has led to a deterioration of the rule of law and impunity for those perpetrating violations and abuses... Owing to increasing limitations on UNAMI/OHCHR capacity to verify reports of civilian casualties, the figures cited should be regarded as absolute minimums. The actual number of civilian victims of the violence could be much higher. The number of civilians who have died from the secondary effects of violence, such as lack of access to basic food, water or medicine, after fleeing their homes or who remained trapped in areas under ISIL control or in areas of conflict. remains unknown. Children, pregnant women, persons with disabilities and elderly people have been particularly vulnerable.

'As of 10 December 2014, it was estimated that more than two million persons have been displaced within Iraq, comprising some 334,011 families. Over 945,000 individuals are displaced in the Kurdistan Region of Iraq (KR-I), while over 900,000 were spread throughout other governorates, including Anbar, Baghdad, Diyala, Kirkuk, Ninewa, and Salah al-Din, with smaller numbers in Karbala, Babil, Najaf, Muthanna, Thi-Qar and Basra. Areas under the control of ISIL and associated armed groups or in areas characterized by violence remain difficult to access for the provision of humanitarian assistance. Large numbers of civilians remained trapped or displaced in areas under the control of ISIL and their security and access to humanitarian assistance remained of primary concern. With the onset of winter, it has become even more critical to ensure that the basic humanitarian needs of all those displaced or affected by the violence are met.

'UNAMI/OHCHR continued to receive reports of serious violations of international humanitarian law and gross human rights violations and abuses perpetrated by ISIL, with an apparent systematic and widespread character. These include attacks directly targeting civilians and civilian infrastructure, executions and other targeted killings of civilians, abductions, rape and other forms of sexual and gender based violence perpetrated against women and children, slavery and trafficking of women and children, forced recruitment of children, destruction or desecration of places of religious or cultural

- significance, wanton destruction and looting of property, and denial of fundamental freedoms.'4
- 5.1.5 The same report stated that: 'In December [2014], conflict was ongoing through parts of Anbar, Ninewa, Salah al-Din, Kirkuk and Diyala governorates. The Iraqi security forces continue to make gains in many areas. Other terrorist attacks and instances of violence continued to take place in Baghdad and other areas of the country, not directly affected by the recent armed conflict.'
- 5.1.6 The FCO reported in December 2014 that:

'Levels of terrorist violence in Iraq have remained high over the last three months [October to December 2014]. More than 1030 people were killed in Baghdad between October and December. On 19 November, a suicide bomber killed at least four people in Erbil. This was the first significant bomb attack in Erbil in over a year. The UN reported that at least 2,472 civilians and 1,134 members of the Iraqi Security Forces have been killed since October... Reports continue to appear of sectarian atrocities and human rights abuses committed by Shia militias. In their report, Absolute Impunity , Amnesty International claim that the executions, abductions and extortion that have been committed by Shia militias amount to war crimes.' ⁵

5.1.7 Jane's observed in January 2015 that

'Fatalities are highest among the Iraqi civilian population. Growing antigovernment and anti-Shia sentiment within Sunni constituencies has helped Islamic State establish control over the majority of territory in Anbar, Salaheddine, and Nineveh, and this is enabling them to contest territory in Kirkuk, Diyalah, Babil and Baghdad provinces. In insurgent-occupied territory, civilians are at severe risk of execution and torture if they fail to comply with Sharia law or are suspected of working against the Islamic State. In contested areas, Coalition airstrikes and indiscriminate Iraqi army airstrikes present severe death and injury risks for civilians. In non-insurgent occupied or contested territory in northern and central Iraq, Sunni insurgents are likely to use IED-based and shooting attacks to target security forces, government officials, Shia individuals, neighbourhoods, and religious sites. Sunni insurgents also have the capability to mount co-ordinated attacks, combining suicide bombing with fire and manoeuvre and taking hostages... The deployment of Shia militias to protect religious shrines and to combat the Islamic State also presents a high risk of retaliatory attacks targeting Sunni civilians. Such attacks are likely to follow mass executions targeting captured Shia militiamen, Iraqi soldiers or civilians by jihadists. [Vehicleborne improvised explosive devices] VBIED attacks are likely in Baghdad's Shia neighbourhoods, targeting public spaces including markets, mosques

⁴ UNAMI, Report on the Protection of Civilians in Armed Conflict in Iraq: 11 September – 10 December 2014, Introduction, February 2015

http://www.uniraq.org/index.php?option=com_k2&view=itemlist&task=tag&tag=Human

Foreign and Commonwealth Office, Human Rights and Democracy Report 2014, Countries of Concern: Iraq, https://www.gov.uk/government/publications/iraq-country-of-concern/iraq-country-of-concern-latest-update-31-december-2014 12 March 2015, accessed on 26 March 2015

and government buildings. Such attacks pose severe death and injury risks to bystanders. Neighbourhoods adjacent to the Green Zone, such as Karadat Maryam, are among the safest from IED attacks but not immune. There is also a high risk of inaccurate mortar and rocket fire targeting those areas, along with Baghdad International Airport.'6

6. New government and policies

- 6.1.1 Following the national elections in April 2014, the incumbent Prime Minister Nouri al Maliki's State of Law bloc was the dominant political group. However Maliki's '... route to a third term was upended by the June 204 IS-led offensive. U.S. officials largely blamed the offensive's success on Maliki's efforts to marginalize Sunni leaders and citizens.' ⁷ The UNAMI report covering events between 11 September and 10 December 2014, stated:
 - '... on 8 September, the new Iraqi Prime Minister, Haider al-Abadi, announced the formation of a national unity government. The Council of Representatives [COR] also approved al-Abadi's proposed ministerial programme that included a number of reforms aimed at tackling issues such as corruption, the restructuring of the armed forces, marginalisation and human rights violations. As part of this ministerial programme, on 9 September the Council of Ministers established a reconstruction fund to rebuild areas damaged by the conflict and military operations. Furthermore, the Council of Ministers agreed to compensate and facilitate the return of displaced persons to their homes and to prepare a national action plan to assist them.

'On 13 September, the Prime Minister announced the halting of shelling and airstrikes by ISF against civilian-populated areas and reiterated his commitment to the protection of civilians.' 8

6.1.2 The Congressional Research Service observed that::

'The Cabinet appeared to satisfy U.S. and Iraqi factional demands for inclusiveness of the Sunni Arabs and the Kurds. Factional disputes caused Abbadi to avoid naming choices for the key security posts of Defense and Interior ministers, and agreement on the two posts was not achieved until October 23, when the COR confirmed Mohammad Salem al-Ghabban as Interior Minister and Khalid al-Ubaydi as Defense Minister. The selection of Ghabban drew criticism from many Sunni figures because he is a leader of the Badr Organization, the political arm of the Shiite militia of the same

http://www.uniraq.org/index.php?option=com_k2&view=itemlist&task=tag&tag=Human Rights&lang=en accessed on 31 March 2015

⁶ Janes, Iraq, Security, updated 26 January 2015, https://janes.ihs.com/CustomPages/Janes/DisplayPage.aspx?DocType=Reference&ItemId=+++1303 454, accessed 26 March 2015 (subscription only)

⁷ Congressional Research Service, Iraq: Politics, Security, and US Policy, p18, http://fas.org/sgp/crs/mideast/RS21968.pdf 27 February 2015, accessed on 26 March 2015 ⁸ UNAMI, Report on the Protection of Civilians in Armed Conflict in Iraq: 11 September – 10 December 2014, p2, February 2015

name. The faction is headed by Hadi Al-Amiri, who many Shiites were suggesting be named Interior Minister, but who was strongly opposed by Sunnis because of the militia's abuses of Sunnis during the sectarian conflict of 2006-2008. Ubaydi, a Sunni, was an aircraft engineer during the rule of Saddam Hussein, and became a university professor after Saddam's downfall.

'A major feature of the Abbadi government is that it incorporates many senior faction leaders, although some posts lack significant authority.' 9

6.1.3 The new government's policies have attempted to address some of the Sunnis grievances:

'U.S. officials say they have pressed Abbadi, with some success, to adopt policies that can win greater support among Sunnis. He has ordered the ISF to cease shelling Sunni-inhabited areas that are under the control of Islamic State forces and abolished the "Office of the Commander-in- Chief," restoring the regular chain of command. In November 2014, he replaced 36 Iraqi Army commanders and 24 Interior Ministry officials. Abbadi has also sought to publicly disclose significant instances of corruption; he announced in November 2014 that 50,000 ISF personnel on the payrolls were not actually performing military service.

'In an attempt to alter Sunni opinion, Abbadi has also announced that a "National Guard" force will be established in which locally recruited fighters, reporting to provincial governments, will protect their home provinces from the Islamic State. The program appears mostly intended to blunt Islamic State influence from Sunni-inhabited areas, and appears intended to revive the concept behind the "Awakening"/Sons of Iraq program, discussed above. The announced program, which received cabinet approval in February 2015 and requires COR approval, appears to reflect a recognition by Abbadi and other Shiite leaders that Sunni Iragis do not want Shiite-led security forces policing Sunni areas. However, the program is planned to also apply to Shiite militias who want to secure Shiite areas, sparking opposition from Sunnis. Also in February 2015, the cabinet approved an amendment to the "de-Baathification" laws (see above) to further re-integrate former members of Saddam's Baath Party into the political process and presumably reduce Sunni resentment of the government. In February 2015, Abbadi lifted the long-standing Baghdad curfew as part of an effort to reduce the sense of Islamic State siege on the government.

'The Abbadi government's attempts to address Sunni demands have also caused agitation among its Shiite base. Activists in Basra Province, through which the majority of Iraq's oil is exported, are attempting to revive a 2008 effort to convert the province into an autonomous region similar to the KRG. Those supporting forming a region assert that the province does not receive a fair share of national revenues. Holding a referendum on region formation requires obtaining signatures of 10% of the province's 160,000 voters, or the

-

⁹ Congressional Research Service, Iraq: Politics, Security, and US Policy, p18, http://fas.org/sgp/crs/mideast/RS21968.pdf 27 February 201, accessed on 26 March 2015

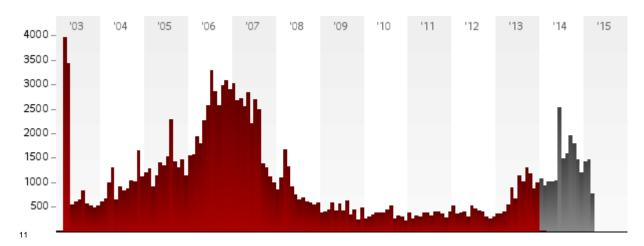
support of one-third of the members of the Basra provincial council. Neither of these benchmarks has been achieved to date.

'On the other hand, abuses committed by Shiite militias, as well as the appointment of Badr Organization figure Mohammad al-Ghabban as Interior Minister, appear to be slowing any broad Sunni shift toward the government and away from supporting the Islamic State. Abbadi's visit to Iran during October 20-21, 2014, raised questions among experts that Abbadi might still be susceptible to arguments from some Iranian leaders to rally the Shiite base and refuse compromise with Sunni factions. After the killing by the militias of a senior Sunni cleric, Shaykh Qasim al-Janabi, in February 2015, Sunni members boycotted the COR for one week.'10

Back to Contents

7. Recent trends in violence in Iraq

7.1.1 The <u>Iraq Body Count database</u> shows fatality trends in Iraq since the start of the conflict in 2003, in the graph titled, 'Documented civilian deaths from violence':



7.1.2 The IBC also observed that: '17,049 civilians have been recorded killed in Iraq during 2014 (up to Dec 30). This is roughly double the number recorded in 2013 (9,743), which in turn was roughly double the number in 2012 (4,622). These numbers do not include combatant deaths, which even by the most cautious tallies have also seen a sharp rise in 2014.'12

Congressional Research Service, Iraq: Politics, Security, and US Policy, p19-20, http://fas.org/sgp/crs/mideast/RS21968.pdf 27 February 2015, accessed on 26 March 2015
 Iraq Body Count, Database, https://www.iraqbodycount.org/database/ undated, accessed on 26 March 2015

¹² Iraq Body Count, Iraq 2014: Civilian deaths almost doubling year on year, https://www.iragbodycount.org/analysis/numbers/2014/ 1 January 2015, accessed on 26 March 2015

7.1.3 The UNAMI report covering the period 11 September to 10 December 2014 stated:

'From the beginning of January until 10 December 2014, at least 33,368 civilians casualties have resulted from the ongoing violence, including at least 11,602 killed and 21,766 wounded. In the period between 1 June and 10 December 2014, when the conflict spread from Anbar to other areas of Iraq, UNAMI/OHCHR recorded at least 20,252 civilian casualties, including at least 7,801 killed, and 12,451 wounded.

'Additionally, the number of civilians who have died from the secondary effects of violence, such as lack of access to basic food, water or medicine, after fleeing their homes or who remained trapped in areas under ISIL control or in areas of conflict is unknown. Children, pregnant women, persons with disabilities, and elderly people remain particularly vulnerable.'

7.1.4 The UNAMI collated the following data to March 2015 for the whole of Iraq:

	1	1
Month	Killed	Injured
March 2015	729	785
February 2015	611	1353
January 2015	790	1469
December 2014	680	1360
November 2014	936	1826
October 2014	856	1490
September 2014	854	1604
August 2014	1265	1198
July 2014	1186	1978
June 2014	1531	1763
May 2014	603	1108
April 2014	610	1311
March 2014	484	1104
	•	•

http://www.uniraq.org/index.php?option=com_k2&view=itemlist&task=tag&tag=Human Rights&lang=en accessed on 31 March 2015

 $^{^{13}}$ UNAMI, Report on the Protection of Civilians in Armed Conflict in Iraq: 11 September – 10 December 2014, p4, February 2015

February 2014	564	1179
January 2014	618	1052
December 2013	661	1201
November 2013	565	1186
October 2013	852	1793
September 2013	887	1957
August 2013	716	1936
July 2013	928	2109
June 2013	685	1610
May 2013	963	2191
April 2013	595	1481
March 2013	229	853
February 2013	418	704
January 2013	319	960
December 2012	230	655
November 2012	445	1306
·	•	•

14

7.1.5 Musings on Iraq considering the security situation in Iraq in 2014 observed:

'The center of the country witnessed the most violence as usual.... Salahaddin had the highest number of attacks with 2,288, almost matched by Baghdad's 2,278. After that Anbar had 1,912, Ninewa 1,390, Diyala 919, Babil 624, Kirkuk 573, Basra 119, Karbala 28, Wasit 26, Qadisiyah 24, Maysan 13, Dhi Qar 7, Najaf 5, Muthanna 2, and Irbil 1. Salahaddin was the base for several insurgent groups such as the Baathist Naqshibandi and the Islamic State. They were carrying out a concerted effort to undermine the security forces there at the start of the year, and then became one of the main battlefronts in Iraq after the summer. Baghdad has always been a

_

¹⁴UNAMI, UN Casualties for March 2015, 1 April 2015, http://www.uniraq.org/index.php?option=com_k2&view=item&id=3565:un-casualty-figures-for-march-2015&Itemid=633&lang=en accessed on 1 April 2015

favorite target of insurgents who were attempting to stoke sectarian tensions, and undermine the government. Anbar was where open fighting started at the very end of 2013. Ninewa was very similar to Salahaddin where insurgents focused upon Mosul and the surrounding areas going after the security forces, government officials, and the tribes to prepare for the summer. Diyala, Babil and Kirkuk had longtime militant bases in places like the Hamrin Mountains, Jurf al-Sakhr and Hawija, which were used to launch operations into the surrounding areas. Basra surprisingly had the sixth most attacks. IS launched some car bombs into the province, but there was a lot of other violent activities there likely done by gangs and militias. The rest of the south saw sporadic attacks, but were largely saved from the chaos going on in the rest of Iraq.

'Musings On Iraq recorded 24,725 killed and 37,970 wounded. That was by far the highest amount for any organization tracking violence in Iraq. Iraq Body Count's year end figure was 17,073. That included civilians, police, sahwa, and militiamen, but not the army or peshmerga. The United Nations had 12,282 deaths and 23,126 injured, while the Iraqi government reported, 15,538 fatalities and more than 22,000 wounded. Musings On Iraq uses Iraqi and international press reports, and is no way comprehensive. There are plenty of incidents that do not get covered. The Iraqi and Kurdish government also stopped reporting on Iraqi Security Force (ISF) and peshmerga losses when the summer offensive stared. Towards the end of the year however, the Peshmerga Ministry did release some figures on its casualties from after June.

'The number of deaths by province largely followed the number of attacks in each... Salahaddin had 5,725 fatalities, Baghdad 5,160, Anbar 4,881, Diyala 2,130, Babil 1,507, 874 in Kirkuk, 200 in Karbala, 128 in Basra, 42 in Wasit, 18 in Najaf, 15 in Maysan, 10 in Irbil and Qadisiyah each, 8 in Muthanna, and 6 in Dhi Qar.

'June was the deadliest month with 4,172. Deaths remained high for the following four months with an average of 2,414 deaths each. Then the figures dropped with 1,831 in November and 1,774 in December the lowest amount of the year.

'Civilians were the main casualties in Iraq... 17,098 died during the year, with another 26,590 wounded. The army and police had 6,152 deaths and 6,757 injured, the peshmerga 895 killed and 4,034 wounded, the Asayesh, 8 dead and 13 wounded, and the sahwa 570 killed and 576 injured. Again, these figures show the lack of reporting by government agencies for losses amongst the security forces. The difference between the number of peshmerga dead and wounded was more than four fold. Conversely, the numbers for the ISF's fatalities and injured were almost the same. Usually there are twice or more injured as killed in wars pointing to a lack of information being shared by the authorities... Vehicle borne improvised explosive devices (VBIEDs) have been a major tool of the Islamic State and mark its rise and fall during the year. From January to May there were 91.6 car bombs per month. This was a sign that IS was preparing for its summer offensive. Surprisingly this type of attack declined in the following months with an average of 53.1 from June to December. In fact, by the end of the

year, it appeared that IS's networks were thoroughly disrupted as there were only 21 VBIEDs in December, the fewest since 2012 with only one car bomb wave lasting three days from December 9-11. A further sign that IS had lost its capabilities was the fact that southern Iraq, which had been a favorite target to stir sectarian divisions, was not attacked at all during November and December. Instead VBIEDs were increasingly used in military operations in Anbar and Salahaddin against the ISF.'15

7.1.6 Although most fatalities occurred in contested areas of Ninewa, Anbar and Salah al-Din, Baghdad continued to experience significant levels of violence, recording the highest number of fatalities in a single province in 2014. Musings on Iraq tabulated provisional statistics on the number of security incidents, deaths (including civilians and non-civilians, such as members of the security forces and ISIL) based on media reports during 2014:

	Feb	Mar	Apr	May	Jun	Jul	Aug	Sep	Oct	Nov	Dec	Yr	
Jan													
Anb	241	173	213	181	139	157	147	143	105	174	110	129	1,912
Bab	36	47	50	60	87	59	65	71	43	44	35	27	624
Bag	222	185	207	180	192	181	220	172	189	152	177	201	2,278
Bas	4	7	7	16	15	8	11	12	11	15	4	9	119
Dhi	2	1	1		1	1	1						7
Diy	70	65	71	70	59	132	150	94	57	57	42	52	919
Irb											1		1
Kar		2	1	1	1	1	5	9	5	1		2	28
Kir	50	71	52	68	24	63	63	58	43	23	24	34	573
May	3	2	1	2	1					1	3		13
Mut	1			1									2
Naj						1	1		2	1			5
Nin	169	184	180	186	183	101	82	76	52	65	54	58	1,390
Qad	1				1		7	6	5	1	2	1	24
Sal	209	216	204	219	201	196	185	171	177	205	140	165`	2,288
Was	6	2	5	6	1	1		1	1	2	1		26
Мо	1,014	955	992	990	905	901	937	813	690	741	593	678	10,209

Musings on Iraq, 2014 Deadliest Year In Iraq Since Civil War Period, 6 January 2015,
 http://musingsoniraq.blogspot.co.uk/2015/01/2014-deadliest-year-in-iraq-since-civil_6.html accessed on 20 March 2015
 Iraq Body Count, 'Iraq 2014: Civilian deaths almost doubling year on year', 1 January 2015,

¹⁶ Iraq Body Count, 'Iraq 2014: Civilian deaths almost doubling year on year', 1 January 2015 https://www.iraqbodycount.org/analysis/numbers/2014/, date accessed: 19 January 2015



Chart 2 - Deaths In Iraq By Province 2014

	Jan	Feb	Mar	Apr	May	Jun	Jul	Aug	Sep	Oct	Nov	Dec	Yr
An b	300	184	343	271	310	523	448	395	658	624	560	265	4,88 1
Ba b	23	118	129	108	137	251	183	120	52	250	72	64	1,50 7
Ba g	504	352	340	387	390	357	453	419	441	590	488	439	5,16 0
Ba s	3	6	7	15	15	17	24	10	19	6	2	4	128
Dhi	1	1	1		1	1	1						6
Diy	156	72	113	117	79	293	263	256	66	173	227	315	2,13 0
Irb											10		10
Kar		5	4	3	1	5	128	14	13	26		1	200
Kir	37	40	29	70	42	185	118	124	89	13	51	76	874
Ma y	2	2	1	6	1					1	2		15
Mu t	1			7									8
Naj						13			5				18
Nin	171	206	192	243	204	1,04 2	89	971	275	201	129	122	3,84 5
Qa d	1						2		6		1		10
Sal	280	297	438	208	282	1,48 4	590	525	552	461	286	322	5,72 5
Wa s	4	2	9	21		1				2	3		42
Мо	1,48 3	1,28 5	1,60 6	1,45 6	1,46 2	4,17 2	2,29 9	2,83 4	2,17 6	2,34 7	1,83 1	1,60 8	24,7 25
												+16 6	(+16 6)
												1,77 4	

Wounded In Iraq By Province 2014

	Jan	Feb	Mar	Apr	May	Jun	Jul	Aug	Sep	Oct	Nov	Dec	Yr
An b	730	437	627	555	563	592	866	677	590	487	453	334	6,911
Ba b	85	264	283	212	273	326	342	243	185	202	207	103	2,725
Ba g	1,10 3	828	874	870	811	840	817	958	1,17 9	1,39 9	1,26 3	849	11,79 1
Ba s	1			1	1	12	16	21		1		1	54
Dhi	1	4				19	4						28
Diy	150	138	159	233	89	337	279	258	144	205	569	81	2,642
Irb											23		23
Kar		5	15			12	70	40	25	55		4	226
Kir	151	85	102	176	64	224	248	321	116	56	52	40	1,635
Ma y				17									17
Mu t				35									35
Naj						70			12				82
Nin	188	277	260	358	372	277	197	563	27	68 + 1,23 0		81	3,898
Qa d					1		2	5	20				28
Sal	463	490	555	420	428	975	478	537	749	678	453	432	6,658
Wa s	8	3	14	47		17					15		104
Мо	2,88 0	2,53 1	2,88 9	2,92 4	2,60 2	3,70 1	3,31 9	3,62 3	3,04 7	3,15 1	3,03 5	1,92 5	37,97 0
										+ 1,23 0		+ 1,11 3	(+111 3)

7.1.7 Joel Wing in Musings on Iraq, collated media reports on the number of incidents and casualties across Iraq by week from June 2014 to February 2015. The number of incidents in March 2015 (616) was broadly similar to those in February 2015. The number of incidents and casualties were highest in the summer of 2014 and gradually decline to early 2015:

Date	Incidents	Dead	Wounded
Jun 1-7	228	612	1,020
Jun 8-14	234	1,889	890
Jun 15-21	177	804	755
Jun 22-28	207	740	800
Jun 29-30	59	127	236
JUN	905	4,172	3,701
Jul 1-7	203	526	651
Jul 8-14	214	577	628
Jul 15-21	230	444	1,009
Jul 22-28	224	589	801
Jul 29-31	66	163	230
JUL	937	2,299	3,319
Aug 1-8	270	1,122	885
Aug 9-14	180	710	1,152
Aug 15-21	150	731	499
Aug 22-28	156	523	798
Aug 29-31	59	125	289
AUG	815	3,211	3,623
Sep 1-7	169	616	751
Sep 8-14	168	467	731
Sep 15-21	170	625	794
Sep 22-28	157	396	576
Sep 29-30	49	126	287
SEP	713	2,230	3,139

¹⁷ Musings on Iraq, Charts On Violence In Iraq 2014 Part I - Provincial Statistics, 6 January 2015, http://musingsoniraq.blogspot.co.uk/2015/01/charts-on-violence-in-iraq-2014-part-i.html accessed on 26 January 2015

Oct 1-7	175	456	687
Oct 8-14	189	560	880
Oct 15-21	159	499	780
Oct 22-28	160	346	596 + 1,230
Oct 29-31	72	574	227
ОСТ	755	2,434	3,170 + 1,230
Nov 1-7	154	611	828
Nov 8-14	134	470	607
Nov 15-21	139	323	479
Nov 22-28	139	321	640
Nov 29-30	40	206	535
NOV	606	1,931	3,089
Dec 1-7	148	581	482
Dec 8-14	156	233 + 166	444 + 1,113
Dec 15-21	133	377	340
Dec 22-28	161	558	494
Dec 29-31	91	117	233
DEC	689	2,032	3,106
Jan 1-7	184	434	464
Jan 8-14	170	730	493
Jan 15-21	182	390	515
Jan 22-28	189	466	894
Jan 29-31	90	288	529
JAN	815	2,308	2,895
Feb 1-7	155	380	688
Feb 8-14	170	406	559
Feb 15-21	165	573	364
Feb 22-28	165	371	687 + 386
FEB	655	1,730	2,683
Mar 1-7	172	372	587
Mar 8-14	133	348	656

Mar 15-21	141	299	503
Mar 22-28	170	235	406
MAR*	616	1254	2152

^{*} Does not include final three days of the month 18

- 7.1.8 The Iraq Body Count indicated that it was difficult to identify the perpetrators of violence in Iraq in 2014. 19 The IBC source observed:
 - 'Among the 17,049 civilians recorded killed, many deaths were attributable to the actions of specific armed groups while the perpetrators of many killings remain unknown. 1,748 civilians were reported killed by Iraqi military air strikes, while 4,325 were killed by ISIS. A further 10,858 civilians were reported killed by unidentified actors, where it has not been possible to establish which of the major actors, or possibly other, less well-identified groups, were involved. 118 civilians were reported killed by US-Coalition air strikes, the first time since 2011 that civilian deaths have been directly attributable to US-Coalition actions. 20
- The same source additionally observed a significant increase in combatant 7.1.9 fatalities among insurgent groups such as ISIL.21
- 7.1.10 Data compiled by the blogger Joel Wing reported a marked decline in IEDs throughout 2014, indicating a declining capability by ISIL to launch such attacks. The source recorded 91.6 car bombs per month over the period January to May, which fell to 53.1 car bombs from June to December and only 21 VBIEDs in December, the fewest since 2012.²²

Updates of the levels and trends in violence are provided in the blog, Musings on Irag, maintained by Joel Wing, 23

Back to Contents

Non state armed groups

2015

¹⁸ Musings on Iraq, Casualties Continue To Drop In Iraq 4th Week of March 2015, 30 March 2015, http://musingsonirag.blogspot.co.uk/, accessed on 31 March 2105

Iraq Body Count, 'Iraq 2014: Civilian deaths almost doubling year on year', 1 January 2015, https://www.iraqbodycount.org/analysis/numbers/2014/, date accessed: 19 January 2015 ²⁰ Iraq Body Count, 'Iraq 2014: Civilian deaths almost doubling year on year', 1 January 2015, https://www.iraqbodycount.org/analysis/numbers/2014/, date accessed: 19 January 2015

²¹ Iraq Body Count, 'Iraq 2014: Civilian deaths almost doubling year on year', 1 January 2015, https://www.iraqbodycount.org/analysis/numbers/2014/, date accessed: 19 January 2015 Musings on Irag, 2014 deadliest year in Irag since civil war period', 6 January 2015. http://musingsoniraq.blogspot.co.uk/2015/01/2014-deadliest-year-in-iraq-since-civil 6.html, date accessed: 20 January 2015

23 Musings on Iraq, regularly updated, http://musingsoniraq.blogspot.co.uk/, accessed on 26 March

- 7.1.11 Although the Islamic State of Iraq and the Levant (ISIL) remained the main insurgent group in Iraq, other Sunni anti-government groups included Jaysh Rijal-al Tariqah al-Naqshabandia (JRTN), the General Military Council of Iraqi Revolutionaries, the Fallujah Military Council, the Council of Revolutionaries Tribes of Anbar, the 1920 Brigades, the Islamic Army of Iraq, Jayish al-Mujahidin and Ansar al-Islam.²⁴
- 7.1.12 UNAMI reported that, 'On 28 October [2014] the Council of Ministers approved a decree regularizing the Popular Mobilization Units to fight against ISIL. A number of reports, however, indicated a number of armed groups fighting against ISIL operate outside of Government control.' ²⁵ There are estimated to be 100,000 in the Shiite militias mobilised in the defence of Baghdad. ²⁶ The main armed Shiite groups operating in Iraq were the Badr Brigades; the Mahdi Army; Asa'ib Ahl al-Haq and Kata'ib Hizbullah. According to Amnesty International, Shia groups were backed by successive Iraqi governments and operated like regular armed forces, but outside any legal framework. ²⁷

Back to Contents

8. Displacement

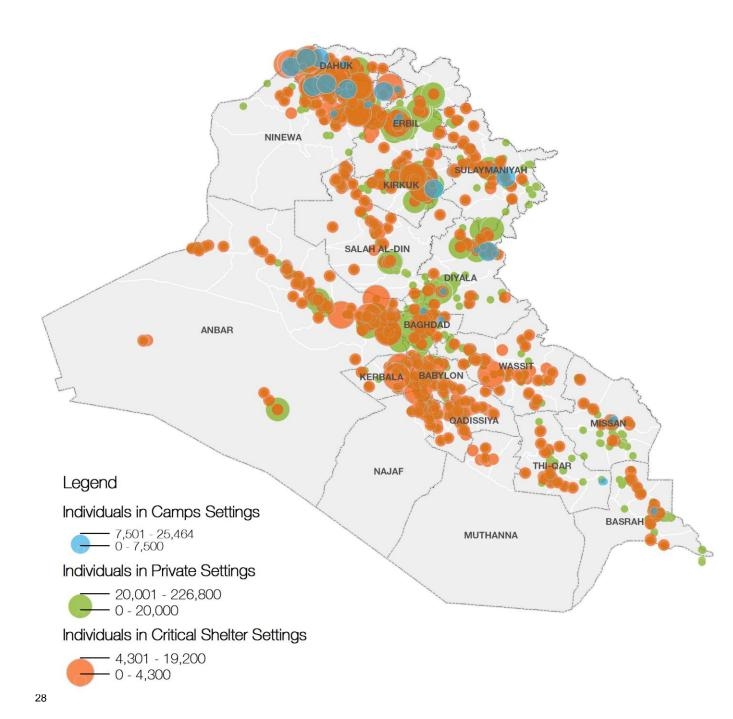
8.1.1 From the beginning of January 2014 through 12 March 2015, the DTM identified 2,634,492 internally dis-placed individuals (439,082 families) dispersed across 2,949 distinct locations in Iraq... The map below represents the displaced population by private, camp and critical shelter settings:

²⁴ Institute for the Study of War, 'Beyond The Islamic State: Iraq's Sunni Insurgency', October 2014, p.9, http://www.understandingwar.org/report/beyond-islamic-state-iraqs-sunni-insurgency, date accessed: 19 January 2015

²⁵ UNAMI, Report on the protection of civilians in armed conflict in Iraq: 11 September to 10 December 2014, p19, February 2015, 2014

http://www.uniraq.org/index.php?option=com_k2&view=itemlist&task=tag&tag=Human-Rights&lang=en accessed on 1 April 2105

Congressional Research Service, Iraq: Politics, Security, and US Policy, 27 February 2015, p10, http://fas.org/sgp/crs/mideast/RS21968.pdf 27 February 2015, accessed on 26 March 2015
 Amnesty International, 'Iraq: Absolute impunity: militia rule in Iraq', 14 October 2014, p.17, http://www.amnesty.org/en/library/asset/MDE14/015/2014/en/17cbb7ef-7ca4-4b5a-963e-661f256fddb0/mde140152014en.pdf, date accessed: 20 January 2015



8.1.2 The same source reported that: 'In total, the Kurdistan Region of Iraq (KRI) hosts an estimated 1,034,448 displaced individuals (or 172,408 families), which accounts for 41% of the overall displaced populations. Outside of northern Iraq, Anbar hosts the second largest displaced population of 398,334 individuals (15%), followed by Kirkuk with 344,730 individuals (13%) and Baghdad with 325,692 displaced individuals (12%).'

Approximately 2% of IDPs – just over 60,000 persons – were documented

²⁸ International Organisation for Migration, Displacement Tracking Index I DTM, Round XVI, p1, March 2015 http://iomirag.net/dtm-page, accessed on 31 March 2015

Page 26 of 60

as being displaced from Baghdad, the majority (42,618) to different locations within the governorate.²⁹

Further background on displacement trends in Iraq, refer to the Home Office country information and guidance report, 'Internal relocation (and technical obstacles)', 24 December 2014 and section 2.2

Back to Contents

9. **Sectarianism**

- 9.1.1 Sources identify the significance of sectarian divisions in Iraq, which have been exacerbated in 2014 following an increase in violence that has affected civilians of all ethnic and religious backgrounds. The OCHA 2014/15 Iraq Humanitarian Needs Overview: Summary, published in October 2014, explained that this included not only minorities such as Yezidis; Christians or Turkmen in the north, but also included Shiites and Sunnis. The source also observed that, '[p]rotection concerns are equally faced by groups who are now in the minority in the areas of displacement, including those from Shia and Sunni communities.'30
- 9.1.2 Sectarianism remained a driver of violence with ISIL adapting its political and military strategy, for example by targeting Shia civilians in Baghdad, to precipitate a sectarian response from the Iraqi government; as demonstrated by the handling of anti-government protests in late 2012.31 In 2015 sectarian violence continued, in late January 2015 at least 72 people from the majority Sunni village of Barwanah in Diyala governorate were singled out and killed by Shia armed groups. A report carried by the New York Times reported that witness accounts suggested militia men started calling out names of people. prior to the mass execution. Intense clashes around Barwanah had occurred in the days preceding and in recent months Barwanah hosted a number of internally displaced persons, including those from the nearby village of Sinsil, a stronghold for ISIL according to local officials cited.³²
- 9.1.3 In a speech at a security summit in Baghdad, Prime Minister Al-Abadi, making an apparent reference to the atrocities in Barwanah in January 2015 that government or militia fighters who took part in serious criminal behaviour should be regarded as 'outlaws' and were 'no less dangerous than terrorists'33

²⁹ International Organisation for Migration, Displacement Tracking Index I DTM, Round XVI, p4, March 2015 http://iomirag.net/dtm-page, accessed on 31 March 2015

³⁰ OCHA 2014/15 Iraq Humanitarian Needs Overview: Summary, published in October 2014, p.7, http://reliefweb.int/mwg-internal/de5fs23hu73ds/progress?id=My2beZzO3j, date accessed: 24 November 2014

³¹ Institute for the Study of War, 'The Islamic State: a Counter-Strategy for a Counter-State', July 2014, p.23, http://www.understandingwar.org/sites/default/files/Lewis-Center%20of%20gravity.pdf, date accessed: 19 January 2015

³² New York Times, Government Allies Are Said to Have Slaughtered Dozens of Sunnis in Iraq, http://www.nytimes.com/2015/01/30/world/middleeast/government-allies-are-said-to-have-killeddozens-of-sunnis-in-iraq.html, date accessed: 2 February 2015

33 Al Jazeerra, Iraqi PM talks tough amid more violence', 31 January 2015,

Additional background information on sectarian divisions in Iraq can be found in the <u>COI Service bulletin</u>, <u>Security Situation update 2013</u>, dated August 2013.

Back to Contents

10. Security situation by governorate

10.1 Baghdad

Demography

- 10.1.1 The Central Organisation for Statistics and Information Technology estimated in 2003 that the population of Baghdad governorate in 2011 would be 7,055,196, while the population for Baghdad city in 2003-2007 would be 5,750,000. The UN's Joint Analysis Unit estimated in 2013 that Baghdad governorate had a population of 6,696,596 (21.1% of total the Iraqi population) describing the province as 'surrounded by the governorates of Diyala, Wassit, Babil, Anbar, and Salah Al-Din. The governorate is the political and economic capital of Iraq. It is the smallest governorate but the most populous. The governorate is divided into ten districts: Abu Ghraib, Adhamiya, Kadhimiya, Karkh, Mada'in, Al-Resafa, Tarmia, Mahmoudiya, Sader/1, and Sader/2. Neither source takes into account movements into and out of the governorate during 2014 and 2015.
- 10.1.2 Precise information on the ethnic demography of Baghdad is limited. A US Congressional Research Service report in February 2015 referred to the population of Baghdad city as reportedly 80% Shia. A letter from the British Embassy on Violence in Baghdad by Area, dated 31 August 2013, identified mixed areas of Baghdad, which included the districts of Khadamiyah; Karkh; Doura; Karradah and Rusafa. Sunni areas were identified as Mansour, with small Sunni enclaves found in the district of Adhamiyah. Shia areas were identified as Sadr City; New Baghdad and Jihad Bayaa.
- 10.1.3 For background information on the ethno-religious demographic changes in Baghdad, compare Columbia University's (The Gulf 2000 Project) reports, Ethno-religious neighbourhoods in Metropolitan Baghdad, end of 2009 and Ethno-religious neighbourhoods in Metropolitan Baghdad 2003. In a blog dated November 2009 in Musings on Iraq, Joel Wing discusses a series of maps produced by Dr. Michael Izady of Columbia's School of International

http://www.aljazeera.com/news/middleeast/2015/01/iraqi-pm-talks-tough-violence-150131102234157.html, date accessed: 2 February 2015

35 UN Joint Analysis Unit, Baghdad governorate profile, 2013 file:///G:/My%20Documents/GP-Baghdad%202013.pdf accessed on 26 March 2015

³⁶ Congressional Research Service, The 'Islamic State' Crisis and US Policy, p6, 11 February 2015, http://fas.org/sgp/crs/mideast/R43612.pdf accessed on 26 March 2015

³⁷ British Embassy Baghdad, 'Violence in Baghdad by area', 31 August 2013, available on request

³⁴Central Organisation for Statistics and Information (accessed via Geohive), http://www.geohive.com/cntry/iraq.aspx, 2003, accessed on 26 March 2015

and Public Affairs charting the segregation of Baghdad from 2003 to 2008. The maps indicate the Sunni dominated districts were increasingly in the western part of the city, with enclaves in the south and centre. 38 Musings on Iraq has selection of maps of Baghdad governorate and city³⁹

Control of territory

- 10.1.4 The Institute for the Study of War, Control of Territory report, dated 12 March 2015, showed Baghdad governorate under the control of the Iragi Security Forces. 40 The ISW's ISIL sanctuary map, as at 12 January 2015, showed ISIL attack and support zones include areas in and around Baghdad governorate.41
- 10.1.5 Sources indicated that non-state armed groups remained active within Baghdad governorate. Both the Long War Journal (LWJ) and the Institute for the Study of War reported that ISIL had adopted a battle plan against Baghdad based on the 'Baghdad Belts' offensive drawn up by ISIL's predecessor, the Islamic State of Iraq (ISI). The plan sought to target the outer provinces and key areas surrounding the capital, with the aim of controlling to 'Baghdad Belts' before launching an assault on Baghdad city. 42 The ISW defined the Baghdad Belts as:

'[the] residential, agricultural, and industrial areas that encircle the city, and networks of roadways, rivers, and other lines of communication that lie within a twenty or thirty mile radius of Baghdad and connect the capital to the rest of Iraq. Beginning in the north, the belts include the cities of Taji, clockwise to Tarmiyah, Bagubah, Buhriz, Besmayah and Nahrwan, Salman Pak, Mahmudiyah, Sadr al-Yusufiyah, Fallujah, and Karmah. This "clock" can be divided into quadrants: Northeast, Southeast, Southwest, and Northwest.'43

10.1.6 The LWJ explained:

'In the ISI's 2006 plan, the Baghdad belts were divided into five regions: the "Southern Belt," which included northern Babil and southern Diyala provinces [i.e. governorates]; the "Western belt," which included eastern

³⁸ Musings on Iraq, Columbia University Charts Sectarian Cleansing of Baghdad, http://musingsonirag.blogspot.co.uk/2009/11/blog-post.html, 19 November 2009, accessed on 26 March 2015

³⁹ Musings on Iraq, undated, http://musingsoniraq.blogspot.co.uk/, accessed on 1 April 2015 ⁴⁰ Institute for the Study of War, 'Control of Terrain in Iraq', 12 March 2015,

http://www.understandingwar.org/iraq-blog 12 March 2015, date accessed 31 March 2015

⁴¹ Institute for the Study of War, 'ISIS sanctuary map', 15 January 2015, http://www.understandingwar.org/backgrounder/isis-sanctuary-map-january-15-2015, date accessed: 19 January 2015

⁴²ISI's 'Baghdad Belt's' plan was discovered after US forces found a hand drawn map on the body of Abu Musab al Zarqawi, Al Qaeda in Iraq's leader, who was killed in Baqubah in June 2006. See: The Long War Journal, 'Analysis: ISIS, allies reviving 'Baghdad belts' battle plan', http://www.longwarjournal.org/archives/2014/06/analysis isis allies.php#ixzz3PHlpCSic, June 1014, date accessed: 19 January 2015

⁴³ Institute for the Study of War, Baghdad Belts, http://www.understandingwar.org/region/baghdad- belts, undated, accessed on 26 March 2015

- Anbar province and the Thar Thar area [of Anbar]; the "Northern belt," which included southern Salahaddin province and cities such as Taji [in Baghdad governorate]; the "Diyala belt," which included Baqubah and Khalis; and the "Eastern belt," which included the rural areas east of Baghdad.' 44
- 10.1.7 A background briefing from ISW entitled 'ISIS battle plan for Baghdad', dated 27 June 2014 reported at the time that ISIL likely had separate forces that could operate in the northern Baghdad Belts area as well as Anbar governorate⁴⁵, with forces north and south of Fallujah in Thar Thar (Anbar governorate) and Jurf al-Sakhar (Babil see: Security situation in Babil).⁴⁶ Additionally the source noted that at the time of writing in June 2014, ISIL threatened to advance their operations towards Abu Ghraib in the west, whilst also seeking to open lines south east of Baghdad, especially in the vicinity of Mada'in.⁴⁷
- 10.1.8 The ISW report also noted that ISIL was likely to have a presence within the city of Baghdad and that the capital remained potential vulnerable to mass-complex attacks including the use of SVESTs and SVBIEDs.⁴⁸
- 10.1.9 A second report from the ISW entitled Beyond the Islamic State: Iraq's Sunni Insurgency', dated October 2014, also referred to other Sunni groups, including the General Military Council of Iraqi Revolutionaries, (GMCIR), Ansar al-Islam; Jaysh al-Mjahideen and the 1920 s Brigade, as operating in the so-called 'Baghdad Belts' region, notably in northern Baghdad and Abu-Ghraib district to the west.⁴⁹
- 10.1.10 Sources also reported the mobilisation of Shia militia groups in Baghdad, including pro-Iranian paramilitary forces.⁵⁰

http://www.understandingwar.org/backgrounder/isis-battle-plan-baghdad, date accessed: 19 January 2015

2015

46 Institute for the Study of War, 'ISIS Battle Plan for Baghdad', 27 June 2014, p.3,

http://www.understandingwar.org/backgrounder/isis-battle-plan-baghdad, date accessed: 19 January 2015

2015

47 Institute for the Study of War, 'ISIS Battle Plan for Baghdad', 27 June 2014, p.4,

http://www.understandingwar.org/backgrounder/isis-battle-plan-baghdad, date accessed: 19 January 2015

⁴⁸ Institute for the Study of War, 'ISIS Battle Plan for Baghdad', 27 June 2014, p.5, http://www.understandingwar.org/backgrounder/isis-battle-plan-baghdad, date accessed: 19 January 2015

⁴⁹ Institute for the Study of War, 'Beyond The Islamic State: Iraq's Sunni Insurgency', xx October 2015, http://www.understandingwar.org/report/beyond-islamic-state-iraqs-sunni-insurgency, date accessed: 19 January 2015

Long War Journal, 'Analysis: ISIS, allies reviving 'Baghdad belts' battle plan', http://www.longwarjournal.org/archives/2014/06/analysis_isis_allies.php#ixzz3PHlpCSic, date accessed: 19 January 2015
 Institute for the Study of War, 'ISIS Battle Plan for Baghdad', 27 June 2014, p.2,

⁵⁰ Institute for the Study of War, 'ISIS Battle Plan for Baghdad', 27 June 2014, p.5, http://www.understandingwar.org/backgrounder/isis-battle-plan-baghdad, date accessed: 19 January 2015 and Rudaw, 'Iranian official: Basij forces saved Baghdad from ISIS takeover', 14 December 2014, http://rudaw.net/english/middleeast/irag/141220143, date accessed: 20 January 2015

Fatality trends

10.1.11 A number of sources compile data on fatalities and injuries using different methodologies and no dataset can be comprehensive, as such these sources can only provide a guide to the levels of violence.

The following table details population, fatality and displacement figures for Baghdad (refer to the source footnoted for further details):

Population city / governorate	Circa 5 million / 6.6 to 7 million (see demography above)
Civilians killed	Based on IBC data between March 2003 and December 2013 a total of 61,325 civilians were killed in Baghdad. The average number of civilians killed in Baghdad governorate per month over this period was 472, including the surge of 2007/8 which had levels significantly higher than levels experienced in 2014/15. In 2012: 93 civilians killed per month (based on IBC data) In 2013: 224 civilians killed per month (based on IBC data) UNAMI documented 3,702 civilians were killed in Baghdad in 2014, However the Iraq Body Count (IBC) reported 4,767 civilians as killed in 2014.
Civilians injured	8,375 civilians were injured in Baghdad in 2014, with an average of 698 civilians injured per month (UNAMI) 54
Number of persons displaced	As of December 2014, 22,391 internally displaced families (IDPs) were being hosted in 307 locations in Baghdad. 55 5,930 families were displaced from Baghdad; the majority of whom, 4,344, had relocated

Iraq Body Count database, data used between January 2003 and December 2013 (figures for December are incomplete), https://www.iraqbodycount.org/database/, dat accessed: 06 August 2014
 Whilst UNAMI and IBC both record civilian fatality data, the methodology applied will vary and should be considered in any like-for-like comparison. For further details refer direct to the sources.
 Iraq Body Count, 'Iraq 2014: Civilian deaths almost doubling year on year', 1 January 2015, https://www.iraqbodycount.org/analysis/numbers/2014/, date accessed: 19 January 2015

⁵⁴ UN Assistance Mission for Iraq (UNAMI), Civilian casualties, updated to December 2014, http://www.uniraq.org/index.php?option=com_k2&view=itemlist&task=tag&tag=Casualty%20Figures&Itemid=633&lang=en&limitstart=0, date accessed: 26 January 2015

⁵⁵ IOM, Displacement Tracking Matrix, 'Iraq IDP crisis: January to December 25, 2014', http://iomiraq.net/file/1499/download?token=224aj8J0, date accessed: 26 January 2015

elsewhere within the governorate.

As of December 2014, displacement from Baghdad accounted for 1.67 per cent of total displaced families (353,890) in Iraq.⁵⁶

10.1.12 The Iraqi Body Count documented civilian fatalities in based on media reports for 'any perpetrators, in Baghdad province, any weapons, killing 1 or more' for the period 2010 to 2013 (data going back to 2003 is available via its database). These data may include civilians killed for criminal and nonconflict related reasons:

01-Jan-10	90
01-Feb-10	93
01-Mar-10	71
01-Apr-10	215
01-May-10	69
01-Jun-10	128
01-Jul-10	185
01-Aug-10	162
01-Sep-10	93
01-Oct-10	118
01-Nov-10	126
01-Dec-10	87
01-Jan-11	123
01-Feb-11	24
01-Mar-11	49
01-Apr-11	58
01-May-11	98
01-Jun-11	96
01-Jul-11	41
01-Aug-11	95
01-Sep-11	63
01-Oct-11	166

⁵⁶IOM, 'Displacement Tracking Matrix', Datasets – 25 December 2014, http://iomirag.net/file/1498/download?token=F38LG73i, date accessed: 26 January 2015

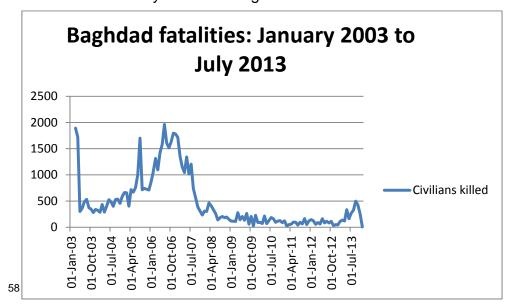
01-Nov-11 01-Dec-11	51 123
Total: 987	
01-Jan-12	146
01-Feb-12	123
01-Mar-12	56
01-Apr-12	91
01-May-12	62
01-Jun-12	163
01-Jul-12	83
01-Aug-12	115
01-Sep-12	81
01-Oct-12	113
01-Nov-12	33
01-Dec-12	50
Total: 1116	
01-Jan-13	45
01-Feb-13	112
01-Mar-13	136
01-Apr-13	120
01-May-13	335
01-Jun-13	162
01-Jul-13	270
01-Aug-13	325
01-Sep-13	498
01-Oct-13	426
01-Nov-13	258
01-Dec-13	390
Total: 3077	_

.

57

⁵⁷ Iraq Body Count, data derived from database, undated, https://www.iraqbodycount.org/database/

10.1.13 The following table, based on data obtained from the Iraq Body Count, shows fatality trends in Baghdad between March 2003 and December 2013:



10.1.14 The UNAMI monthly civilian casualties figures for Baghdad governorate were:

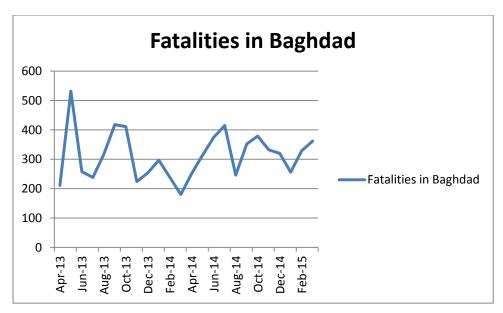
Month / Casualties	Fatalities	Injured	Total casualties
April 2013	211	486	697
May	532	1285	1817
June	258	692	950
July	238	719	957
August	317	955	1272
September	418	1011	1429
October	411	925	1336
November	224	399	623
December	254	555	809
April to December 2013 total	2863	7027	9890

date accessed 1 April 2015 ⁵⁸ Iraq Body Count, Documented civilian deaths from violence, https://www.iraqbodycount.org/database/ undated, accessed on 26 March 2015

1		1
297	585	882
239	551	790
180	477	657
252	581	833
315	617	932
375	715	1090
415	620	1035
246	611	857
352	983	1335
379	983	1362
332	921	1253
320	731	1051
2986	6762	9748
3702	8375	12077
256	758	1014
329	875	1204
362	928	1290
	239 180 252 315 375 415 246 352 379 332 320 2986 3702	239 551 180 477 252 581 315 617 375 715 415 620 246 611 352 983 379 983 332 921 320 731 2986 6762 3702 8375 256 758 329 875

10.1.15 The following graph is based on the above UNAMI for fatalities:

⁵⁹ UU, Casualty figures, January 2014 to February 2015, each month's data released on 1st day of following month, http://www.uniraq.org/index.php?option=com_k2&view=itemlist&task=tag&tag=CasualtyFigures&lang=en, accessed on 1 April 2015



10.1.16 The blog, Musings on Iraq, based on media reports, collated the following figures for security incidents in Baghdad:

	Security incidents
January 2014	222
February	185
March	207
April	180
May	192
June	181
July	220
August	172
September	189
October	152
November	177
December	201
January 2015	205
February	214
March	212*

^{*} Upto 28 March 2015

60 61

Musings on Iraq, Violence down in Iraq in February 2015, 2 March 2015, http://musingsoniraq.blogspot.co.uk/2015/03/violence-down-in-iraq-in-february-2015.html, accessed on 1 April 2015

For information on trends in violence see Musings on Iraq, 2014: Deadliest Year in Iraq Since Civil War Period.⁶²

Back to Contents

Improvised Explosive Device (IED) related attacks

- 10.1.17 Baghdad remained a centre of frequent mass casualty attacks, predominantly, although not exclusive in Shiite neighbourhoods. According to the blogger Joel Wing, Baghdad had always been a target for insurgents in an attempt to stoke sectarian tensions and undermine the government.
- 10.1.18 ISIL was responsible for repeated and deliberate attacks against civilians and civilian infrastructure, including the use of suicide and car bomb attacks, across Iraq including Baghdad. ⁶⁵ For example on 23 July 2014, ISIL claimed responsibility for an SVBIED attack in Baghdad that killed 28 civilians, including five police men in a Shia area of northwest Baghdad; whilst on 25 August ISIL claimed responsibility for a suicide bombing on a Shia mosque in New Baghdad, reportedly in retaliation for an attack on Sunni worshippers in Diyala province on 22 August. ⁶⁶
- 10.1.19 A report from the ISW noted the emergence of Suicide Borne Improvised Explosive Devices (SVESTS) attacks in June 2014, which suggested an adaption by ISIL from the more detectable SVBIED attacks, possibly in response to the increased Shia security presence in the capital. ⁶⁷ Data compiled by the blogger Joel Wing reported a marked decline in IEDs throughout 2014, indicating a declining capability by ISIL to launch such attacks. Although the data did not specifically relate to Baghdad, the source recorded 91.6 car bombs per month over the period January to May, which

⁶¹ Musings on Iraq, Charts On Violence In Iraq 2014 Part I - Provincial Statistics, 6 January 2015, http://musingsoniraq.blogspot.co.uk/2015/01/charts-on-violence-in-iraq-2014-part-i.html, accessed on 31 March 2015

³¹ March 2015
62 Musings on Iraq, 2014 Deadliest Year In Iraq Since Civil War Period, 6 January 2015, http://musingsoniraq.blogspot.co.uk/2015/01/2014-deadliest-year-in-iraq-since-civil_6.html accessed on 20 March 2015

⁶³ UNHCR, UNHCR position on returns to Iraq', 27 October 2014, para 15 http://www.refworld.org/docid/544e4b3c4.html, date accessed: 20 January 2015

⁶⁴ Musings on Iraq, 2014 deadliest year in Iraq since civil war period', 6 January 2015, http://musingsoniraq.blogspot.co.uk/2015/01/2014-deadliest-year-in-iraq-since-civil_6.html, date accessed: 20 January 2015

⁶⁵ UNHCR, UNHCR position on returns to Iraq', 27 October 2015, para 4, http://www.refworld.org/docid/544e4b3c4.html, date accessed: 20 January 2015

⁶⁶ OHCHR/UNAMI, 'Report on the protection of civilians in armed conflict in Iraq: 6 July to 10 September 2014', p.8,

http://www.ohchr.org/Documents/Countries/IQ/UNAMI_OHCHR_POC_Report_FINAL_6July_10Septe mber2014.pdf, date accessed: 20 January 2015

⁶⁷ Institute for the Study of War, 'ISIS Battle Plan for Baghdad', 27 June 2014, p.5, http://www.understandingwar.org/backgrounder/isis-battle-plan-baghdad, date accessed: 19 January 2015

- fell to 53.1 car bombs from June to December and only 21 VBIEDs in December, the fewest since 2012. 68
- 10.1.20 On 18 September 2014 ISIL launched a complex attack on Baghdad's Kadhmiyah neighbourhood in northern Baghdad, likely targeting the Adala Prison. The attack was foiled by ISF. The ISIL assault involved Vehicle-Borne Improvised Explosive Devices (VBIEDs), and Suicide Borne Improvised Explosive Devices (SVBIEDs), as well as mortar rounds likely fired from the northern Baghdad belts region. Elsewhere a VBIED attack targeted the Badr Organisation's offices in Baghdad. According to the ISW, the incident was the first complex, infantry-like assault on Baghdad by ISIL since the fall of Mosul in June. 69
- 10.1.21 The Office for the High Commissioner on Human Rights (OHCHR) and UN Assistance Mission for Iraq (UNAMI) in a report covering events between 6 July and 10 September 2014, reported:

'Baghdad was particularly hard hit by IED attacks, but other areas of the country were not immune. Many are placed in public spaces directly targeting civilians or heedless of the impact on civilians. As with killings noted above, circumstantial information may suggest in general terms who may have been responsible, but in regard to the incidents reported below, the perpetrators are unknown, and no group claimed responsibility.

'On 15 July, two car bombs detonated almost simultaneously in al-Hay market in Sadr City (east Baghdad), killing at least three people and injuring 50 others. On 6 August, two car bombs hit Ur (east Baghdad) and Sadr City (east Baghdad) causing the death of seven civilians and the injury of 22 others in Ur and the death of six and the injury of 29 in Sadr city. One VBIED was detonated in the district of New Baghdad (south east Baghdad) killing six civilians and injuring 18 others. On 7 August, a suicide car bomber attacked a police check point in Abdul Muhsen al-Kadhmi square in Khadmiya (north Baghdad) leaving 13 killed and 25 injured. On 12 August, an attack with a vehicle laden with explosives close to Albu Shujaa Husseiniya inKarrada district (central Baghdad), not far from the house of the Prime Minister-designate, killed at least eight civilians and wounded 51 more. After that, angry residents attacked checkpoints in the area complaining that security forces had failed to prevent incidents. UNAMI/OHCHR also learned that a senior police officer was seriously injured by the protestors, who reportedly had thrown stones at him.

'IEDs were detonated in different part of the city, killing dozens of civilians. UNAMI has received various reports and documented such incidents throughout the country in particular in the Capital Baghdad. On 7 July, four IEDs detonated in different areas of the city, of which one near a playground

⁶⁹ Institute for the Study of War, 'Warning Intelligence Update: ISIS attacks Baghdad', 18 September 2014, http://www.understandingwar.org/backgrounder/warning-intelligence-update-isis-attacks-baghdad, date accessed: 19 January 2015

Page 38 of 60

⁶⁸ Musings on Iraq, 2014 deadliest year in Iraq since civil war period', 6 January 2015, http://musingsoniraq.blogspot.co.uk/2015/01/2014-deadliest-year-in-iraq-since-civil_6.html, date accessed: 20 January 2015

in Nahrawan (southern Baghdad), two placed under civilian vehicles, and a suicide bomber detonating his explosives killed a minimum of five civilians and wounded 22 others. On 10-12 July, eight IEDs exploded in different areas of the city, of which two in local markets in al-Mada'in (south Baghdad) and Shaab (northeast Baghdad) districts, four placed under civilian vehicles and a vehicle rigged with explosives killed at a minimum six civilians and wounded 29 others. On 14 July, two car bombs detonated in central and southwest Baghdad, killing six civilians and wounding 18 others. A VBIED detonated later in the day in Bayaa (southwest Baghdad) killing three and wounding seven.'

'Sunni areas have not spared either. On 17 July, an IED exploded in a market in Taji (northern Baghdad) killing two civilians and wounding five others. On 4 August, an IED was detonated in the district of Ghazaliya (west Baghdad) causing one death and six injuries. On 13 August, a car bomb in al-Amil (central/western Baghdad) killed two and wounded seven. On 20 August, an improvised explosive device in Mahmoudiya (south Baghdad) killed one and wounded four more.

'On 10 September, two attacks in New Baghdad (eastern Baghdad), one with a vehicle laden with explosives and the other by an individual driving a vehicle rigged with explosives, killed at least 17 and wounded at least 60.' ⁷⁰

10.1.22 Jane's noted in January 2015 that:

'In Baghdad, property adjacent to religious, government, and security buildings are at highest risk of being temporarily seized during firefights with insurgents, while a sustained vehicle-borne improvised explosive device (VBIED) campaign targeting Shia neighbourhoods is also likely. Despite the Islamic State's aspirations to overrun the capital, the concentration of Shia militias and ongoing Coalition airstrikes will probably prevent this. Instead, insurgents are likely to increase the number of suicide and VBIED attacks and focus their efforts on targeting high-profile Shia religious shrines, such as Khathimiya in Baghdad and al-Askari mosque in Samarra. A successful attack on such shrines would significantly increase the risk of large-scale and widespread retaliatory attacks by Shia militias against Sunni communities. Such an event is likely to unite the Sunni against the federal government, a major insurgent objective.'

10.1.23 The UNAMI report on protection of civilians covering the period 11 September to 10 December 2014 stated that:

'Baghdad and other areas of the country continued to suffer from terrorist attacks - however, the perpetrators of many of these attacks remain unknown. ISIL claimed an attack on 3 November targeting Ashura pilgrims, announcing online that a suicide bomber had carried out the attack, driving a vehicle laden with explosives into Tunis, northern Baghdad, which is a

http://www.ohchr.org/Documents/Countries/IQ/UNAMI_OHCHR_POC_Report_FINAL_6July_10September2014.pdf, date accessed: 20 January 2015

Page 39 of 60

⁷⁰ OHCHR/UNAMI, 'Report on the protection of civilians in armed conflict in Iraq: 6 July to 10 September 2014', p.22-23,

largely Shi'a-inhabited area. Six civilians were killed and at least 13 were wounded '71

10.1.24 The same report observed that:

'Explosions either directly targeting civilians or conducted irrespective of their presence, took place across the entire country. These attacks occurred in and around restaurants and cafes, public parks, market places, public transport, places of worship, public buildings and security check points. IEDs were employed in a variety of formats, including body-borne IEDs (BBIEDs), vehicle-borne IEDs (VBIEDs) and suicide vehicle-borne IEDs (SVBIEDs). Attacks impacted and targeted civilians of all sects and ethnicities, in neighborhoods across Iraq that were both homogenous and mixed.

'Baghdad saw the highest volume of attacks. During the reporting period, there were 258 IED attacks in the city. On 18 September, an unspecified IED targeted al-Adala prison in Kadhimiya district (northern Baghdad), reportedly killing at least 24 persons and wounding 90 others. A series of explosions continued through the city over a three day period between 18-20 September, with four VBIEDs and two IEDs killing at least 24 and wounding another 96 in Tobchi, Iskan, Karrada, Mahmoudiya, Yousufiya and Taji districts.

'Another wave of explosions struck a few days later between 22 and 24 September, when the city was hit by six IEDs and two VBIEDs in predominately Shi'a parts of the city. At least 18 people were killed and another 80 wounded. On 1 October, two IEDs were detonated in Awairij (southern Baghdad), one in Baya'a (southwestern Baghdad) and one in Diyala Bridge (southeastern Baghdad), killing at least seven civilians and wounding 34 more. On the same evening a VBIED struck New Baghdad (eastern Baghdad) killing at least 13 and wounding 47 more. On 11 October during a series of three VBIED attacks, one striking the Jekok area of Kadhimiya (northern Baghdad) killed at least 30 civilians and wounded at least 60 more. During this period, Kadhimiya was targeted three times within four days, including with another VBIED that killed at least 21 civilians and wounded 52 more.

'The city also saw several attacks on mosques during times of worship. On 19 October an attack by an individual wearing an explosive vest outside a Shi'a mosque in Harthiya (eastern Baghdad) killed at least 15 civilians and wounded 24 more, who were reportedly attending a funeral. On 20 October, another individual wearing a BBIED targeted worshippers leaving after noon prayers in Sinak (central Baghdad), killing two civilians and wounding eight more. A series of attacks also targeted pilgrims in Baghdad en route to and from Karbala to celebrate the religious holiday of Ashura between 2 and 5 November.

⁷¹ UNAMI, Report on the Protection of Civilians in Armed Conflict in Iraq: 11 September – 10 December 2014, p12, February 2015 http://www.uniraq.org/index.php?option=com_k2&view=itemlist&task=tag&tag=Human Rights&lang=en accessed on 31 March 2015

'On 29 November, five IED attacks occurred in the districts of Baya'a, Sha'ab, Sheikh Omar, al-Amin and Mada'in. One IED was detonated in the morning in Baya'a (southwestern Baghdad) killing one civilian and injuring five others. Another IED was detonated inside a bus in Sha'ab (northeastern Baghdad) leading to the death of two civilians and the injury of six others. One IED was detonated in the morning in Sheikh Omar (central Baghdad) claiming the life of one civilian and injuring seven others. An IED detonated in al-Amin (east Baghdad) killing one civilian and injuring eight others. Another IED detonated in Mada'in (southern Baghdad) injuring two civilians.

'On 1 December, three IED attacks occurred in the districts of Ur, Al-Amil and Nahrawan. One IED was detonated on a restaurant in Ur district (eastern Baghdad) leading to the death of one civilian and injuries to nine others. A second IED was detonated on a super market in al-Amil (southwestern Baghdad) leading to the death of one civilian and the injury of eight others. A third IED was detonated on a play hall in Nahrawan (southeastern Baghdad), killing three civilians and injuring eight others. On 2 December, three IED attacks hit different districts in Baghdad. On the morning, one IED was detonated in Doura (southern Baghdad) killing two civilians and injuring seven others. In the evening an IED was detonated inside a bus in Bab al-Sham, an industrial area (northeastern Baghdad) leading to the death of three civilians and the injury of six others. In the evening, one IED detonated inside a café in al-Amin (eastern Baghdad) killing one civilian and injuring six others.

'On 3 December, five IED attacks hit different districts in Baghdad. One IED was detonated in the industrial area in Taji district (northern Baghdad) killing two civilians and injuring six others. An IED detonated in a public restaurant in Habibiyah district (east of Baghdad) killing three civilians and injuring 10 others. One IED detonated in Iskan district (northwestern Baghdad) killing two civilians and injuring five. An IED detonated in a wholesale grocery market in Amiriya district (western Baghdad) leading to the killing of two civilians and the injury of eight others. Another IED was placed under a minibus in Nahda district (eastern Baghdad, majority Shi'as) killing one civilian and injuring five others.

'On the evening of 4 December, two vehicles rigged with explosives were detonated in Sadr city (east Baghdad): the first detonated in Oula Suq leading to the killing of nine civilians and the injury of 28 others while the second was detonated near Orozdi Traffic Lights, killing 12 persons and injuring 41.

'On 8 December, seven IED attacks hit different districts in Baghdad. In the morning, one IED targeted a bakery in Furat (western Baghdad) causing the death of two civilians and the injury of five others. In the morning, one IED targeted civilians in a bazaar in Ur (eastern Baghdad) causing the death of one civilian and the injury of eight others. In the morning, one under vehicle IED killed a university professor in Suliakh (north Baghdad). At noon, one IED targeted civilians in a bazaar in Arab Jbour in Doura (southern Baghdad) causing the death of one civilian and the injury of two others. In the evening, one IED targeted civilians in a bazaar in Sadr city (east Baghdad) causing the death of one civilian and the injury of two others. In the evening, one IED

was detonated in Sha'ab (northeastern Baghdad) causing the injury of five civilians. In the evening, one IED targeted pilgrims in Yousufiya (southern Baghdad) causing the death of two civilians and the injury of eight others.'⁷²

Back to Contents

Kidnappings, abductions and extra-judicial killings

- 10.1.25 There were cases of abductions, kidnappings and forced evictions in Baghdad carried out by armed groups affiliated to or supportive of government forces, as well clashes between ISF and non-state armed groups or between Shia armed groups. For example on 9 July the pro-Iranian Shiite group, the AAH, reportedly abducted civilians from the al-Mohandisseen area, Eastern Baghdad, who were taken to an unknown location.⁷³ On 22 July armed groups driving civilian vehicles without number plates and accompanied by ISF vehicles entered the majority Sunni area of Daria, in south east Baghdad, and threatened the residents, claiming they were affiliated to ISIL. After the incident reportedly 50 families left to relocate to Erbil and Sulaymaniyah.⁷⁴
- 10.1.26 A statement issued by Sunni scholars in Baghdad reported that in several prominent Baghdad neighbourhoods Sunni populations had been forcibly driven out by government forces and Shiite militias.⁷⁵
- 10.1.27 In September 2014, Amnesty International documented four Sunnis who were abducted and killed reportedly by Shia militias⁷⁶, and a further six individuals who were abducted and still missing at the time the report was written in October 2014.⁷⁷ In the same report, the Amnesty researcher quoted a member of AAH, on duty at a checkpoint north of Baghdad, unaware that he was speaking with a representative of Amnesty International:: "if we catch 'those dogs' [Sunnis] coming down from the Tikrit area we execute them; in those areas they are all working with DA'ESH (IS).

⁷² UNAMI, Report on the Protection of Civilians in Armed Conflict in Iraq: 11 September – 10 December 2014, p24-25, February 2015

http://www.uniraq.org/index.php?option=com_k2&view=itemlist&task=tag&tag=Human Rights&lang=en accessed on 31 March 2015

⁷³ OHCHR/UNAMI, 'Report on the protection of civilians in armed conflict in Iraq: 6 July to 10 September 2014', p.20,

http://www.ohchr.org/Documents/Countries/IQ/UNAMI_OHCHR_POC_Report_FINAL_6July_10Septe mber2014.pdf, date accessed: 20 January 2015

⁷⁴ OHCHR/UNAMI, 'Report on the protection of civilians in armed conflict in Iraq: 6 July to 10 September 2014', p.21,

http://www.ohchr.org/Documents/Countries/IQ/UNAMI_OHCHR_POC_Report_FINAL_6July_10Septe mber2014.pdf, date accessed: 20 January 2015

75 Rudaw, 'Group accuses Iraqi government of expelling Sunnis from Baghdad', 20 December

⁷⁵ Rudaw, 'Group accuses Iraqi government of expelling Sunnis from Baghdad', 20 December 2014, http://rudaw.net/english/middleeast/iraq/201220141, date accessed: 20 January 2015

⁷⁶ Amnesty International, Absolute Impunity, Militia rule in Iraq, p6-9, October 2014, http://www.amnesty.org.uk/sites/default/files/absolute_impunity_iraq_report.pdf accessed on 30 March 2015

Amnesty International, Absolute Impunity, Militia rule in Iraq, p15-16, October 2014, http://www.amnesty.org.uk/sites/default/files/absolute_impunity_iraq_report.pdf accessed on 30 March 2015

They come to Baghdad to commit terrorist crimes. So we have to stop them". ⁷⁸

10.1.28 The UNAMI report covering the period July to September 2014 observed that:

'A number of abductions and kidnappings have also been carried out by armed groups affiliated to, aligned with, or supporting government forces' and reported one example

'On 9 July, members of AAH reportedly abducted some civilians in the al-Mohandisseen area, Palestine Street, eastern Baghdad, and took them to an unknown location. On 10 July, at least 23 farmers were abducted near a vegetable trading market in Balad District (south Salah al-Din). The farmers, who were said to be Arab Sunni from Yathrib sub-district had travelled to Balad to sell their products but were abducted by AAH. The fate of those abducted is unknown.'

10.1.29 The same report observed that

'There were a large number of assassinations and killings recorded from various parts of the country. Baghdad Governorate was particularly affected, where a large number of bodies, often unidentified, had been recovered on a daily basis. Many of the victims were found shot with their hands tied behind their back executed while a high proportion exhibited signs of having been tortured prior to death. A majority of these attacks appear to be of a sectarian nature.

'In July and August 2014, Iraqi police found the remains of a young man who had died of gunshot wounds in Husseiniya (northeast Baghdad). Similar cases were also reported in cities such as Sadr City, Kadhimiya, Zafaraniya, Shula, Bab-El sham, Abu Dsheer, al-Sadda, Al litafiya, Al-Ubaidi, Doura, Mahmoudiya, Suliakh and Taji, al-Dora, al-Ma'mil, al-Sh'ab, al-Baladiyat, al-Bayaa, al-Amil, Zayouna, al- Shaab, and al-Salikh.' ⁷⁹

10.1.30 The UNAMI report covering events between September and December 2014 stated:

'Assassinations and killings, including targeting of specific groups, were recorded in large numbers across the country.... Recovered bodies frequently exhibited gunshot wounds, mostly to the head, and were sometimes found blindfolded and/or with their hands and/or feet tied. Some also exhibited signs of ill treatment or torture... Baghdad continued to be most afflicted with killings by unknown perpetrators, with reports that the Medical Legal Institute in the capital receives on some days between 18 and

mber2014.pdf, date accessed: 20 January 2015

⁷⁸ Amnesty International, 'Iraq: Absolute impunity: militia rule in Iraq', 14 October 2014, p.18, http://www.amnesty.org/en/library/asset/MDE14/015/2014/en/17cbb7ef-7ca4-4b5a-963e-661f256fddb0/mde140152014en.pdf, date accessed: 20 January 2015

⁷⁹ OHCHR/UNAMI, 'Report on the protection of civilians in armed conflict in Iraq: 6 July to 10 September 2014', p.22, http://www.ohchr.org/Documents/Countries/IQ/UNAMI_OHCHR_POC_Report_FINAL_6July_10Septe

23 unidentified bodies; an increase from mid-July reports when it had been receiving around 15 unidentified bodies per day. UNAMI/OHCHR received reports of 124 incidents of unidentified bodies in Baghdad during the reporting period. On 3 October, police found the remains of 14 men who had died from gunshot wounds in Mashtal, Baladiyat, Sadr City, Sha'ab, Tarmiya and al-Utaifiya areas of the city [September to December 2014]. On 14 November 16 bodies were found in Husseiniyah. According to sources, the bodies allegedly belonged to members of a local militia. On 30 November, police found the remains of three bodies in the districts of E'lam and Saidiya. The body of a male was found in E'lam (southern Baghdad) – the victim had been shot. The bodies of two women were found in Saydiya (western Baghdad). Both had been stabbed.

'On 1 December, the police found the remains of two males who had died from gunshot wounds: one in the district of Ubaidi (eastern Baghdad) and the other in Fadhiliyah (eastern Baghdad). On 4 December, the police found the remains of one male bearing marks of torture and stab-wounds in Sadr district (east Baghdad). The police found the remains of another two males who had sustained gunshot wounds: one in Sh'ab district (northeast of Baghdad) and one in Ur (eastern Baghdad). Additionally, the police found the remains of a male who had died from gunshot wounds in Zafaraniyah (southern Baghdad).^{'80}

For general background information on Baghdad see: <u>IOM, Baghdad</u> governorate profile, September 2014 Refer also to the Home Office report on 'Internal relocation (and technical obstacles)', 24 December 2014 and relevant sections on Baghdad

Back to Contents

10.2 Babil

Control of territory

10.2.1 The Institute for the Study of War, Control of Territory report, dated 12 March 2015, showed Babil's capital, Al-Hillah, to be under the control of the Iraqi Security Forces, but reported that Yusufiyah in the north of the governorate was an area that ISW was watching (because of a risk of conflict / or where the control of which may change).⁸¹

Fatality trends

10.2.2 The following table details population, fatality and displacement figures for Babil governorate (refer to the source footnoted for further details):

http://www.uniraq.org/index.php?option=com_k2&view=itemlist&task=tag&tag=Human Rights&lang=en accessed on 31 March 2015

⁸⁰ UNAMI, Report on the Protection of Civilians in Armed Conflict in Iraq: 11 September – 10 December 2014, p22, February 2015

Institute for the Study of War, 'Control of Terrain in Iraq', 12 March 2015, http://www.understandingwar.org/iraq-blog 12 March 2015, date accessed: 31 March 2015

Population	1,820,673 (est for 2011) 82 83
Civilians killed	In 2012: 28 civilians killed per month
	In 2013: 40 civilians killed per month ⁸⁴
	Based on data recorded by the blogger Joel Wing, 1,507 persons were killed in 2014 in Babil, an average of 126 persons killed per month. ⁸⁵
	Based on IBC data between January 2003 and December 2013 a total of 6,739 civilians were killed in Babil governorate. The average number of civilians killed per month over this period was 52.6.
Number of persons displaced	As of December 2014, 5,774 internally displaced families (IDPs) were being hosted in 208 locations in Babil governorate ⁸⁶
	1,389 families were displaced from Babil; just under half of whom, 664, had relocated elsewhere within the governorate; others had moved mainly to Baghdad and Kerbala.

10.2.3 The following table, based on data obtained from the Iraq Body Count, shows fatality trends in Babil between March 2003 and December 2013:

_

http://iomiraq.net/file/1498/download?token=F38LG73i, date accessed: 26 January 2015

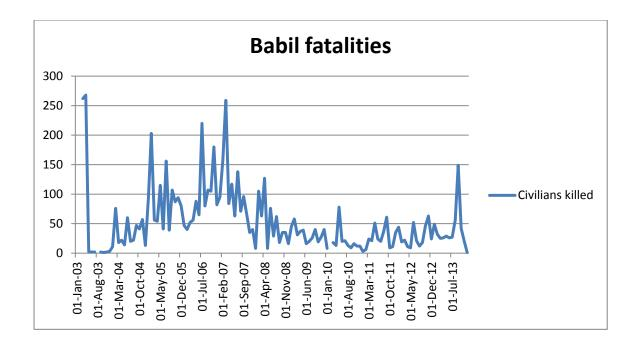
⁸² Central Organization for Statistics and Information Technology, population census data, 16 October 1997, accessed via Geohive, Iraq, http://www.geohive.com/cntry/iraq.aspx, date accessed: 26 January 2015

January 2015

83 Geohive, population estimate for 2011, 1,820,673, Iraq, http://www.geohive.com/cntry/iraq.aspx, date accessed: 26 January 2015

⁸⁴ Iraq Body Count database, data used between January 2003 and December 2013 (figures for December are incomplete), https://www.iraqbodycount.org/database/, date accessed: 06 August 2014 ⁸⁵ UN Assistance Mission for Iraq (UNAMI), Civilian casualties, updated to December 2014, http://www.uniraq.org/index.php?option=com_k2&view=itemlist&task=tag&tag=Casualty%20Figures&Itemid=633&lang=en&limitstart=0, date accessed: 26 January 2015

⁸⁶ IOM, Displacement Tracking Matrix, 'Iraq IDP crisis: January to December 25, 2014', http://iomiraq.net/file/1499/download?token=224aj8J0, date accessed: 26 January 2015 ⁸⁷ IOM, 'Displacement Tracking Matrix', Datasets – 25 December 2014,



88

Security incidents

10.2.4 Joel Wing in a blog entry entitled '2014 Deadliest Year In Iraq Since Civil War Period', dated 6 January 2015, noted that the area of Jurf al-Sakhr in Babil had militant bases which were used to launch attacks in the surrounding areas, but reported at year's end, the major ISIL base of Jurf al-Sakhr had been destroyed and the insurgents dispersed to the north of the governorate. ⁸⁹ A later post dated 23 January 2015 observed that the loss of Jurf al-Sakhar had significantly improved security in southern Iraq, not least because the town was a major car bomb factory for ISIL. ⁹⁰ However the source observed that a consequence of the military success had been significant levels civilian displacement from the area. The source, citing a parliamentarian from Babil, noted that civilians would be unable to return to area until the area had been cleared of thousands of explosives which could take up to 6 months. Other sources referred to indicated it be 8-10 months before civilians could return home. ⁹¹

-

⁸⁸Iraq Body Count database, data used between January 2003 and December 2013 (figures for December are incomplete), https://www.iraqbodycount.org/database/, date accessed: 06 August 2014 ⁸⁹ Joel Wing, 'Musings on Iraq, '2014 Deadliest Year In Iraq Since Civil War Period', 6 January 2015, http://musingsoniraq.blogspot.co.uk/2015/01/2014-deadliest-year-in-iraq-since-civil_6.html. date accessed: 8 January 2015

⁹⁰ Musings on Iraq, 'The clearing of Iraq's Jurf Al-Sakhr, Babil and its impact', 15 January 2015, http://musingsoniraq.blogspot.co.uk/2015/01/the-clearing-of-iraqs-jurf-al-sakhr.html, date accessed: 20 January 2015

⁹¹ Musings on Iraq, 'The clearing of Iraq's Jurf Al-Sakhr, Babil and its impact', 15 January 2015, http://musingsoniraq.blogspot.co.uk/2015/01/the-clearing-of-iraqs-jurf-al-sakhr.html, date accessed: 20 January 2015

- 10.2.5 The OHCHR/UNAMI, 'Report on the protection of civilians in armed conflict in Irag: 6 July to 10 September 2014' recorded several incidents in the Babil area:
 - ' ... [O] n 9 July, two car bombs exploded in Imam District in Babil, around 50 km north of Hilla, killing two and wounding seven. On the same day, a car bomb exploded in Hilla near the Federal Court, with reports ranging from no to three casualties and burning of cars. On 18 August, Two car bombs hit Iskandariya on 18 August: one was detonated in front of Rafidaeen Bank. wounding three civilians; another one exploded in front of Iskan hospital, killing one civilian and wounding five others. On 25 August, two car bombs exploded in Hilla. One went off near al-Zahraa Shi'a mosque, the other one next to the Governorate building: three civilians were wounded and several cars were burnt.'92
- 10.2.6 The same source further recorded the occurrence of abductions in Babil by unknown perpetrators, noting on 6 September 2014, that more than 20 males were abducted in Iskandariya in Babil by unknown gunmen. The source provided no further details.93
- 10.2.7 News media recorded a car bomb attack in late December 2014 which occurred in Hittin Compound in Alexandra district, northern Babil. It was not known if there were injuries or fatalities.94

More data on incidents is available on the blog, Musings on Irag. 95

For general background information on Babil see: Joint Analysis and Policy Unit, Babil Governorate Profile, January 2015

Back to Contents

10.3 Southern governorates of Basrah, Najaf, Muthanna, Thi-Qar, Missan, Quadissiya and Wassit

Control of territory

10.3.1 The Institute for the Study of War, Control of Territory report, dated 12 March 2015, showed the southern governorates of Kerbala, Najaf, Muthanna,

http://www.ohchr.org/Documents/Countries/IQ/UNAMI_OHCHR_POC_Report_FINAL_6July_10Septe mber2014.pdf, date accessed: 20 January 2015

http://www.ohchr.org/Documents/Countries/IQ/UNAMI OHCHR POC Report FINAL 6July 10Septe mber2014.pdf, date accessed: 20 January 2015

http://www.english.shafaaq.com/index.php/security/12655-car-bomb-explosion-in-a-residentialcomplex-in-babil, date accessed: 3 February 2015

⁹² OHCHR/UNAMI, 'Report on the protection of civilians in armed conflict in Iraq: 6 July to 10 September 2014', p.23,

³ OHCHR/UNAMI, 'Report on the protection of civilians in armed conflict in Iraq: 6 July to 10 September 2014', p.24,

²⁴ Shafag, 'Car bomb explosion in a residential complex in Babil', 28 December 2014,

Musings on Iraq, updated regularly, http://musingsoniraq.blogspot.co.uk/ accessed on 1 April 2015

Basrah, Thi-Qar, Missan, Quadissiya and Wassit to be under the control of the Iraqi Security Forces. 96

Fatality trends

10.3.2 The following table details population, fatality and displacement figures for governorates in the south (refer to the source footnoted for further details):

Population	6,719,414 ^{97 98}
Civilians killed	Based on IBC data between January 2003 and December 2013 a total of 13,610 civilians were killed in the eight above-referenced southern governorates. The average number of civilians killed per month in the eight provinces over this period was 103.1.
	Muthanna and Quadissiya recorded the lowest monthly rates between 2003 and 2013, with 5.5 and 6 persons killed per month. The highest was Basra with 40 civilians killed per month, followed by Kerbala, with 23 civilians killed each month.
	Recent trends, based on IBC data, showed for the eight southern governorates:
	In 2012: 28 civilians killed per month.
	In 2013: 29 civilians killed per month 99 100
	Based on data recorded by the blogger Joel Wing, 427 persons killed (includes military as well as civilians) in 2014 in the eight southern governorates of Kerbala, Najaf, Muthanna, Basrah, Thi-Qar, Missan,

⁹⁶ Institute for the Study of War, http://www.understandingwar.org/iraq-blog12 March 2015, accessed

²⁶ March 2015

97 Central Organization for Statistics and Information Technology, population census data, 16 October 1997, accessed via Geohive, Iraq, http://www.geohive.com/cntry/iraq.aspx, date accessed: 26

January 2015

98 Geohive, population estimate for 2011, 10,755,650, Iraq, http://www.geohive.com/cntry/iraq.aspx, date accessed: 26 January 2015

⁹⁹ Iraq Body Count database, data used between January 2003 and December 2013 (figures for December are incomplete), https://www.iragbodycount.org/database/, dat accessed: 06 August 2014 Whilst UNAMI and IBC both record civilian fatality data, the methodology applied will vary and should be considered in any like-for-like comparison. For further details refer direct to the sources.

Quadissiya and Wassit, an average of 36 persons killed per month. 101

Number of persons displaced

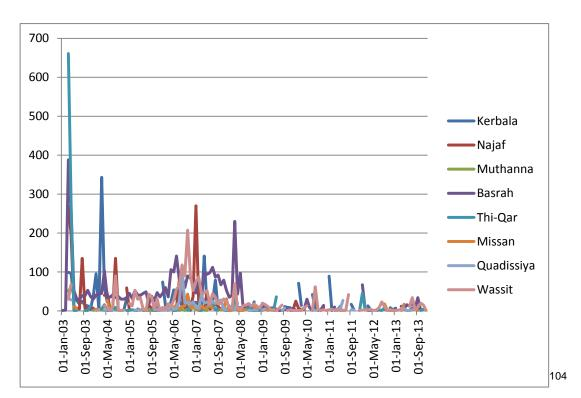
As of December 2014, 37,015 internally displaced families (IDPs) were being hosted in 630 locations in the governorates of Kerbala, Najaf, Basrah, Thi-Qar, Missan, Quadissiya and Wassit. 102 No data was available for Muthanna governorate.

IOM's Data Tracking Matrix recorded no data for IDPs displaced from the southern governorates of Kerbala, Najaf, Basrah, Thi-Qar, Missan, Quadissiya and Wassit. 103

10.3.3 The following table shows fatalities in the governorates of Kerbala, Najaf, Muthanna, Basrah, Thi-Qar, Missan, Quadissiya and Wassit between 2003 and 2013, based on data recorded by Iraq Body Count. Again decision makers should be aware of the differences in data recording between sources:

¹⁰¹ Musings on Iraq, Charts On Violence In Iraq 2014 Part I - Provincial Statistics, 6 January 2015,, http://musingsoniraq.blogspot.co.uk/2015/01/charts-on-violence-in-iraq-2014-part-i.html date accessed: 26 January 2015

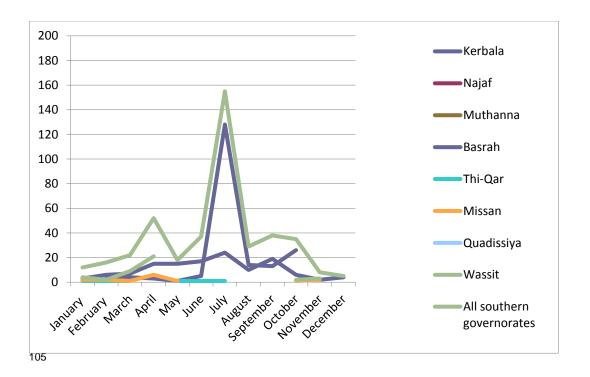
 ¹⁰² IOM, Displacement Tracking Matrix, 'Iraq IDP crisis: January to December 25, 2014', http://iomiraq.net/file/1499/download?token=224aj8J0, date accessed: 26 January 2015
 103 IOM, 'Displacement Tracking Matrix', Datasets – 25 December 2014, http://iomiraq.net/file/1498/download?token=F38LG73i, date accessed: 26 January 2015



10.3.4 The following table shows fatalities in the governorates of Kerbala, Najaf, Muthanna, Basrah, Thi-Qar, Missan, Quadissiya and Wassit over 2014, based on data recorded by Joel Wing on his blog, Musings on Iraq. Decision makers should be aware that the data recording used differs from that used by other sources such as the Iraq Body Count:

-

¹⁰⁴ Iraq Body Count, data extracted from the database, undated, https://www.iragbodycount.org/database/, accessed on 26 January 2015



Security incidents

- 10.3.5 Data publicly reported by the UN Assistance Mission for Iraq (UNAMI) only referred to governorates significantly affected by violence. These were usually contested areas in northern and central Iraq, including Baghdad. 106 The UNHCR's position on returns paper, dated October 2014, confirmed that the current conflict in Iraq was largely concentrated in central and northern governorates, including Baghdad and Babil. However the source further observed: 'The southern governorates also continue to see security incidents, including in the form of car bomb attacks, as well as targeted killings/kidnappings and sectarian reprisal attacks against individuals, including members of political parties, religious and tribal figures. government employees, and professionals.'107
- 10.3.6 In early July intra-Shiite tensions in Karbala lead to violence when the arrest of anti-government Shia cleric Mahmoud al-Sarkhi sparked clashes between his followers and Iragi security forces, killing up to 45 people. The arrest came days after Sarkhi published a letter criticising [Grand Ayatollah] Sistani's decree for Iragis to fight alongside the ISF against Sunni insurgents

http://www.uniraq.org/index.php?option=com k2&view=itemlist&task=category&id=159:civiliancasualties&Itemid=633&lang=en, date accessed: 20 January 2015

UNHCR, UNHCR position on returns to Iraq', 27 October 2015, p.6,

http://www.refworld.org/docid/544e4b3c4.html, date accessed: 20 January 2015

¹⁰⁵ Musings on Iraq, Charts On Violence In Iraq 2014 Part I - Provincial Statistics, 6 January 2015 http://musingsoniraq.blogspot.co.uk/2015/01/charts-on-violence-in-iraq-2014-part-i.html, accessed on 26 January 2015

106 UNAMI, Archived casualty figures,

- (Iraq Business News, 8 July 2014). According to Joel Wing, the Shiite insurgency affected both Karbala and Quadissiya governorates, leading to at least 160 fatalities according to press reports. 109
- 10.3.7 The OHCHR/UNAMI, 'Report on the protection of civilians in armed conflict in Iraq: 6 July to 10 September 2014' confirmed that in July UNAMI human rights officers received various credible reports of the unlawful killing of civilians in a number of locations, including Basra. Further details were not provided in the UNAMI report. The same source also noted that: '[r]eports were received that on 13 July, five Sunni men, aged between 18 and 19, were kidnapped in Abu al-Khaseeb district in Basra.'111 Additionally UNAMI reported:

'On 12 August, four young men with covered faces forced their way into a house in a residential neighbourhood of Abu Khaseeb District, Basra governorate, where they shot a 38 year old man twice in the shoulder, before cutting off his head. The victim lived with his mother, his wife and his two young daughters, all of whom were in the house at the time. Local people believe the only reason for the killing was because he was Sunni. He worked as an engineer for an oil company and his family had a good reputation in the neighbourhood, enjoying cordial relations with the community. At the time of the killing there was an army checkpoint in a nearby street, but the soldier posted did not respond to the sound of gunfire. Following the killing a local man carried the victim's body through the checkpoint and informed the soldier present about what had happened, but he again failed to respond. The police were informed and later told UNAMI/OHCHR that they were investigating.'112

10.3.8 On 25 August 2014, in Karbala, 9 persons were killed and 25 injured in three apparently coordinated bomb attacks in the city. Following the explosions, local authorities closed all roads leading to the city centre (UNAMI, Report on the protection of civilians in armed conflict in Iraq: 6 July to 10 September 2014). 113

¹⁰⁸ Iraq Business News, 'Weekly Security Update, 1 – 7 July 2014', http://www.iraq-businessnews.com/2014/07/08/weekly-security-update-01-07-july/, date accessed: 3 February 2015 Musings on Iraq, 'July 2014 over 5,000

¹¹⁰ OHCHR/UNAMI, 'Report on the protection of civilians in armed conflict in Iraq: 6 July to 10 September 2014', p.22,

http://www.ohchr.org/Documents/Countries/IQ/UNAMI OHCHR POC Report FINAL 6July 10Septe mber2014.pdf, date accessed: 20 January 2015

¹¹¹ OHCHR/UNAMI, 'Report on the protection of civilians in armed conflict in Iraq: 6 July to 10 September 2014', p.24,

http://www.ohchr.org/Documents/Countries/IQ/UNAMI_OHCHR_POC_Report_FINAL_6July_10Septe mber2014.pdf, date accessed: 20 January 2015

¹¹² OHCHR/UNAMI, 'Report on the protection of civilians in armed conflict in Iraq: 6 July to 10 September 2014', p.24,

http://www.ohchr.org/Documents/Countries/IQ/UNAMI_OHCHR_POC_Report_FINAL_6July_10Septe mber2014.pdf, date accessed: 20 January 2015

¹¹³ OHCHR/UNAMI, 'Report on the protection of civilians in armed conflict in Iraq: 6 July to 10 September 2014', p.23,

10.3.9 The UNAMI report covering events between 11 September and 10 December 2014, observed that:

'UNAMI/OHCHR continued to receive reports of abductions carried out by armed groups affiliated to, aligned with, or supporting government forces... UNAMI/OHCHR also continued to receive reports from Basra of abductions believed to stem from the activities of militias active in the area. On 9 September, a Kurdish businesswoman was abducted in central Basra. On 20 October, the Chief of Police in Baghdad announced that the police had facilitated her release. Media reports, however, indicated that the woman escaped from a house in Baghdad where she had been taken. Some media coverage attributed the abduction to the AAH, although there was no evidence corroborating this allegation. UNAMI/OHCHR confirmed the businesswoman's escape with officials and other sources, but these sources were reluctant to attribute responsibility for the abduction.

'On 8 October, three members of the Sunni community were abducted in and around Basra in public places during daylight hours, in front of witnesses, and in one case in close proximity to police checkpoints. Two of the victims were later released, but expressed reluctance to comment on their experience for fear of retaliation. Media and local sources alleged that militias had carried out the abductions. In response to the incidents, in a 14 October press conference the Governor of Basra and his security chiefs claimed that the abductions were criminally motivated and announced the creation of a "High Security Committee to Follow Up on Abduction Incidents." Security chiefs announced that officers would be assigned to the committee to investigate abduction cases and to take steps to prevent further incidents. At time of writing, the fate of the third abductee remained unknown. Subsequent to the Governor's establishment of the High Security Committee, four brothers were abducted from their house in Abu al-Khaseeb district by unidentified gunmen. According to community sources, the gunmen arrived using a four-vehicle convoy in the early hours of 14 November and claimed that they were from the Office of the Prime Minister. Community sources stated that a militia group that suspected the brothers to be supporters or sympathizers of ISIL was responsible for the abduction. Sources later confirmed that all four brothers were freed without payment of a ransom.'114

10.3.10 The same report also stated:

'Basra has also experienced a significant number of abductions by unknown perpetrators. On 11 September, four masked gunmen abducted a doctor from al-Qurna district, north of Basra. On 13 September, doctors working in private clinics in al-Qurna district reportedly suspended their work and held a

http://www.ohchr.org/Documents/Countries/IQ/UNAMI OHCHR POC Report FINAL 6July 10Septe mber2014.pdf, date accessed: 20 January 2015

¹¹⁴ UNAMI, Report on the Protection of Civilians in Armed Conflict in Iraq: 11 September – 10 December 2014, p21, February 2015
http://www.uniraq.org/index.php?option=com_k2&view=itemlist&task=tag&tag=Human-Rights&lang=en accessed on 31 March 2015

demonstration to condemn the abduction and what they claim are similar attacks against doctors. In the evening of the same day, the doctor was released after tribal elders allegedly appealed to the abductors. No ransom was reportedly paid to secure the doctor's release.

'On 11 September, three gunmen in military uniforms abducted the Deputy Dean of Shatt al-Arab College, near al-Fayha Hospital in Basra city center. The Police Chief in Basra announced to the media that on 13 September, his forces raided a safe house located in the marshlands, north of Basra, and rescued the victim. No ransom was allegedly paid to the abductors, who avoided capture. On 1 November, seven masked gunmen abducted a 50-year old male member of the Sunni community from his house in Abu al-Khaseeb district, Basra. His abductors used a white pick-up type vehicle without registration number and took him to an unknown destination.'115

10.3.11 According to Joel Wing's blog, Musings on Iraq, in 2014 Basra had the sixth most number of attacks in Iraq (119). The source commented that whilst ISIL launched some car bomb attacks in the governorate, there was a lot of other violence carried out by gangs and militias.¹¹⁶

Back to Contents

10.4 Kurdistan Region of Iraq: Erbil, Dahuk and Sulamaniyah governorates

Control of territory

10.4.1 The Institute for the Study of War, Control of Territory report, dated 12 March 2015, showed Erbil to be under the control of Kurdish pesh merga forces. The governorates of Dahuk or Sulymaniyah were not listed as an area of potential conflict or territory the ISW was watching; the website of the Kurdistan Regional Government referred to KRI as comprising the governorates of Erbil, Sulymaniyah and Dahuk. 118

Fatality trends

10.4.2 The following table details population, fatality and displacement figures for KRG governorates (refer to the source footnoted for further details):

http://www.uniraq.org/index.php?option=com_k2&view=itemlist&task=tag&tag=Human Rights&lang=en_accessed on 31 March 2015

¹¹⁵ UNAMI, Report on the Protection of Civilians in Armed Conflict in Iraq: 11 September – 10 December 2014, p26, February 2015

¹¹⁶ Joel Wing, 'Musings on Iraq, '2014 Deadliest Year In Iraq Since Civil War Period', 6 January 2015, http://musingsoniraq.blogspot.co.uk/2015/01/2014-deadliest-year-in-iraq-since-civil 6.html. date accessed: 8 January 2015

¹¹⁷ Institute of the Study of War, Control of Terrain in Iraq, 12 March 2105, http://www.understandingwar.org/iraq-blog, accessed 26 March 2015

¹¹⁸ KRG, Geography, undated, http://www.gov.krd/p/page.aspx?l=12&s=050000&r=303&p=213, date accessed: 10 February 2015

Population	2,861,701 119 120
Civilians killed	Based on IBC data between January 2003 and December 2013 a total of 702 civilians were killed in KRI (Erbil, Sulaymaniyah and Dahuk governorates). The average number of civilians killed per month over this period was 5.3. Recent trends, based on IBC data, showed for the governorate: In 2012: 4.5 civilians killed per month In 2013: 3.1 civilians killed per month Based on data recorded by the blogger Joel Wing, 10 persons were killed in 2014 in Erbil governorate, an average of 0.8 persons killed per month. The source did not list Dahuk or Sulaymaniyah. 123
Number of persons displaced	As of December 2014, 133,082 IDP families were being hosted in 303 locations across the three KRI governorates of Erbil, Sulaymaniyah and Dahuk. 124 4,466 families were displaced from Erbil governorate, the vast majority of whom (4,451) had relocated elsewhere in Erbil governorate. There were no figures available for displacement from Sulaymaniyah or Dahuk governorates. 125

¹¹⁹ Central Organization for Statistics and Information Technology, population census data, 16 October 1997, accessed via Geohive, Iraq, http://www.geohive.com/cntry/iraq.aspx, date accessed: 26 January 2015

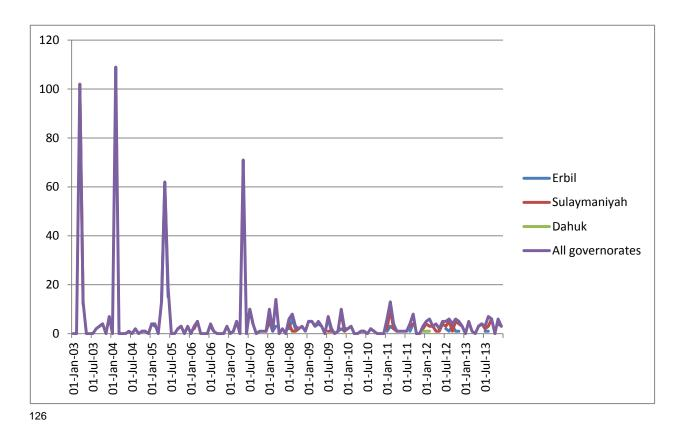
Geohive, population estimate for 2011, 4,620,201, Iraq, http://www.geohive.com/cntry/iraq.aspx, date accessed: 26 January 2015

121 Iraq Body Count database, data used between January 2003 and December 2013 (figures for

¹²¹ Iraq Body Count database, data used between January 2003 and December 2013 (figures for December are incomplete), https://www.iraqbodycount.org/database/, dat accessed: 06 August 2014 ¹²² Whilst UNAMI and IBC both record civilian fatality data, the methodology applied will vary and should be considered in any like-for-like comparison. For further details refer direct to the sources. ¹²³ UN Assistance Mission for Iraq (UNAMI), Civilian casualties, updated to December 2014, http://www.uniraq.org/index.php?option=com_k2&view=itemlist&task=tag&tag=Casualty%20Figures&Itemid=633&lang=en&limitstart=0, date accessed: 26 January 2015

¹²⁴ IOM, Displacement Tracking Matrix, 'Iraq IDP crisis: January to December 25, 2014', http://iomiraq.net/file/1499/download?token=224aj8J0, date accessed: 26 January 2015 IOM, 'Displacement Tracking Matrix', Datasets – 25 December 2014, http://iomiraq.net/file/1498/download?token=F38LG73, date accessed: 26 January 2015

10.4.3 The following table, based on data obtained from the Iraq Body Count, shows fatality trends in KRI (Erbil, Sulaymaniyah and Dahuk) between January 2003 and December 2013:



Security incidents

- 10.4.4 Data publicly reported by the UN Assistance Mission for Iraq (UNAMI) only referred to governorates significantly affected by violence. These were usually contested areas in northern and central Iraq (not the KRI governorates), including Baghdad. 127
- 10.4.5 The UNHCR commented in October 2014 that the security situation in KRI remained relatively stable, with security forces on high alert, imposing strict security protocols to prevent ISIL and affiliated groups from launching attacks in the region. However a mass casualty attack in Erbil governorate did occur in 2014. On 19 November 10 persons were killed in an attack in Erbil when a vehicle loaded with explosives tried to enter the Erbil

http://www.uniraq.org/index.php?option=com_k2&view=itemlist&task=category&id=159:civilian-casualties&Itemid=633&lang=en, date accessed: 20 January 2015

¹²⁸ UNHCR, UNHCR position on returns to Iraq', 27 October 2015, p.6, http://www.refworld.org/docid/544e4b3c4.html, date accessed: 20 January 2015

¹²⁶ Iraq Body Count database, data used between January 2003 and December 2013 (figures for December are incomplete), https://www.iraqbodycount.org/database/, date accessed: 06 August 2014 ¹²⁷ UNAMI, Archived casualty figures,

¹²⁹ Joel Wing, 'Musings on Iraq, '2014 Deadliest Year In Iraq Since Civil War Period', 6 January 2015,

- governorate building in Erbil city, near the Citadel. The casualties included security guards and civilians. According to sources cited the suicide bomber detonated the explosives as security forces shot him before he could enter the building. 132 ISIL later assumed responsibility for the attack. 133
- 10.4.6 The Kurdistan Regional Government's Security Council said in a statement released on the same day, (19 November 2014) that the influx into the region of more than 1 million people fleeing violence elsewhere in Iraq threatened security, and stated that "terrorists" were taking advantage of the influx to infiltrate. 134
- 10.4.7 ISIL threatened KRI territory into mid-2014. On 6 August an ISIL assault saw the Islamic group advance north into the Ninewa Plains and Shirkhan District as far as Makhmour on the southern edge of Erbil governorate. 135 However by year's end Kurdish forces had been able to launch an effective counteroffensive, making advances into ISIL held territories from northern Ninewa into Sinjar and also clearing the north east of Diyala province in Jalawla and Sadiya. 136 The latest ISW control of territory map showed Sinjar and Bashiga, Qaragoush, Tilkif and Wana in Ninewa governorates as areas contested. Several territories in Diyala and Kirkuk governorates were listed as Pesh merga controlled. 137

http://musingsoniraq.blogspot.co.uk/2015/01/2014-deadliest-year-in-iraq-since-civil 6.html. date accessed: 8 January 2015

130 Al Jazeera, 'Suicide car bomb attack hits Iraq's Erbil', 19 November 2014,

http://www.aljazeera.com/news/middleeast/2014/11/deadly-car-bomb-hits-irag-erbil-

2014111992353562885.html, date accessed:10 February 2015

131 KurdishGlobe.net, 'Kurdistan Security Council issues statement on Erbil attack', 24 November 2014, http://www.kurdishglobe.net/article/9CB57276318BEA902D73BA947EB73780/Kurdistan-Security-Council-issues-statement-on-Erbil-attack.html, date accessed: 10 February 2015

See: Human Rights Watch, 'Irag: Spate of Attacks Terrorize

Civilians', http://www.hrw.org/news/2014/11/21/iraq-spate-attacks-terrorize-civilians, date accessed: 20 January 2015 and KurdishGlobe.net, 'Kurdistan Security Council issues statement on Erbil attack', 24 November 2014.

http://www.kurdishglobe.net/article/9CB57276318BEA902D73BA947EB73780/Kurdistan-Security-Council-issues-statement-on-Erbil-attack.html, date accessed: 9 February 2015

¹³³ KurdishGlobe.net, 'Kurdistan Security Council issues statement on Erbil attack', 24 November 2014, http://www.kurdishglobe.net/article/9CB57276318BEA902D73BA947EB73780/Kurdistan-Security-Council-issues-statement-on-Erbil-attack.html, date accessed: 9 February 2015

¹³⁴ Human Rights Watch, 'Irag: Spate of Attacks Terrorize Civilians', http://www.hrw.org/news/2014/11/21/iraq-spate-attacks-terrorize-civilians, date accessed: 20 January 2015

¹³⁵ OHCHR/UNAMI, 'Report on the protection of civilians in armed conflict in Iraq: 6 July to 10 September 2014', p.3,

http://www.ohchr.org/Documents/Countries/IQ/UNAMI_OHCHR_POC_Report_FINAL_6July_10Septe mber2014.pdf, date accessed: 20 January 2015

¹³⁶ Joel Wing, 'Musings on Irag, '2014 Deadliest Year In Irag Since Civil War Period', 6 January 2015, http://musingsoniraq.blogspot.co.uk/2015/01/2014-deadliest-year-in-iraq-since-civil_6.html. date accessed: 8 January 2015

137 Institute for the Study of War, 'Control of Terrain in Irag', 2 July 2014, http://www.understandingwar.org/backgrounder/control-terrain-irag-july-2-2014, date accessed: 3 July 2014

For general background on the KRI governorates see:

- IOM, Erbil governorate profile, September 2014
- IOM, Dahuk governorate profile, September 2014
- IOM Sulaymaniyah governorate profile, September 2014

Back to Contents

Change Record

Version	Date	Change References
1.0	24 April 2015	First version.
2.0	15 October 2015	Second version, to reflect new Country Guidance case of AA

Back to Contents

Version Control and Contacts

Contacts

If you have any questions about the guidance and your line manager or senior caseworker cannot help you or you think that the guidance has factual errors then email the Country Policy and Information Team.

If you notice any formatting errors in this guidance (broken links, spelling mistakes and so on) or have any comments about the layout or navigability of the guidance then you can email the Guidance, Rules and Forms Team.

Clearance

Below is information on when this version of the guidance was cleared:

- version [add version number]
- valid from [add valid from date]
- this version approved by [name of approver], [approver's job title and grade]
- approved on: [date signed off by approver]

Changes from last version of this guidance

[List key changes to this guidance from last version here]

Back to Contents